

Land for New Homes

THE HOUSING MONITOR 2020

Development

Stafford Borough Council

Planning Policy Manager

Stafford Borough Council

Civic Centre

Riverside

Stafford

ST16 3AQ

Telephone Enquiries to:

Forward Planning

(01785) 619 000

Published January 2021

Contents

1.	In	Introduction	3
2.	Н	Housing Monitor Methodology	
3.		Completions	
3	3.1.	Number of dwellings completed each year from 1 April 2011	6
3	3.2.	2. Assessment against the Local Plan	
3	3.3.	3. Completions by Geographical Location	9
3	3.4.	Completions by "Origin" of Commitment	10
3	3.5.	5. Completions by Site Type	11
4.	C	Commitment Sites	13
4	4.1	1 Outstanding Commitments by Planning Status	13
4	.2.	2. Outstanding Commitments by Origin of Commitment	15
4	1.3.	3. Outstanding Commitments by Site Type	16
4	1.4.	. Outstanding Commitments by Year	17
5.	Lo	Local Plan Allocations	18
٧	Ves	estern Stafford SDL	20
6.	W	Windfalls	25
6	6.1.	New Windfall Permissions by Geographical Location	26
6	5.2.	2. New Windfall Permissions by Site Type	27
7.	Si	Sites with Planning Permission	28
Apı	pen	endix A – Settlement Sites (windfall)	30
Apı	pen	endix B - Awaiting the signing of a Section 106 Agreement	93
Apı	pen	endix C – C2 Residential Accommodation	94
Δηι	nen	endix D – Definitions	83

1. Introduction

Land for New Homes is Stafford Borough Council's annual Housing Monitor. The Housing Monitor provides an analysis of the provision and delivery of new dwellings given planning permission by Stafford Borough Council. This is done in accordance with the new Local Plan, which provides policy and guidance for determining planning application permissions.

Land for New Homes identifies sites with extant planning permissions as of 31 March each year to analyse the current housing provision in terms of completions and commitments. It should be noted that this document is different to the Council's '5 Year Housing Land Supply Statement' which identifies the supply of deliverable housing land for the next five years, based on planning commitments.

In terms of the availability of further information on housing matters, the Stafford Borough Council Housing Strategy and associated documents provide broad background information on tenure types and broader housing related issues, which inform the Local Plan, whilst a Strategic Housing Market Assessment (to provide an assessment of the Borough's Affordable Housing requirements), a Five Year Housing Land Supply Statement, a Strategic Housing and Employment Land Availability Assessment (SHELAA) and a Gypsy and Traveller Accommodation Assessment (GTAA) of the Borough are also prepared by the Council. Collectively, these documents - in association with this Housing Monitor - constitute the Borough Council's corporate approach to housing policy and related issues.

2. Housing Monitor Methodology

The Housing Monitor database is compiled from a number of sources in order to identify:

- The number of dwellings built during the previous twelve month period (1 April 2019 31 March 2020), and those built cumulatively since the commencement of the current Local Plan period in 2011;
- The total number of dwellings which could be built by virtue of having permission for residential development;
 NB: Section 106 a separate count is taken of sites where there has been a resolution to grant consent subject to completion of a Section 106 Agreement, but where the Agreements have yet to be completed. These sites are grouped together within Appendix B;
- The outstanding number of dwellings which have been granted planning permission, but which have not yet been completed (firm commitments).
- Sites which are allocated through the Local Plan but have not been granted planning permission are excluded from the Housing Monitor analysis. However, details of these allocations are set out in section 5.

Section 3 of this document identifies the net number of completions for 2019-2020. Section 4 and beyond sets the net number of commitments. C2 residential accommodation figures are included throughout, but a discount has been applied to bedroomed development completions and commitments (see Appendix C). This is to reflect the fact that a proportion of bed spaces in residential homes are likely to be taken up by individuals who do not release their previous dwelling for occupation by a separate householder.

Using the data collected in sections 3 and 4, the Housing Monitor 2020 presents analysis of completions and commitments by:

• Year, geographical location, "origin" of commitment (i.e. whether it is an allocated or a windfall site) and "type" of site (i.e. whether the site is Greenfield or Previously Developed Land).

In section 6, the Housing Monitor 2020 also presents analysis of new windfall permissions granted 2019-2020 (i.e. dwellings on sites not allocated in the Local Plan) by:

Geographical location and site "type".

All of the data collected in order to undertake the analysis set out in the Housing Monitor 2020 is provided in Appendices A to C. This comprises lists of all sites with a valid planning consent has completed this year, has yet to be fully implemented and / or has not lapsed, as well as those sites approved in principle but which are being held in abeyance pending the signing of requisite Section 106 Agreements.

The information is taken from selected fields in the Council's Planning Application System database. The listings in Appendices A to C show for each site:

- Site Type i.e. "Greenfield" or "Previously Developed Land"
- Planning consent details i.e. application number, type and approval (decision) date
- Description, Tenure and Type of the proposal
- Capacity of site with planning consent
- Total completions delivered on the site to date (which include completions in previous years)
- Balance remaining to be built on those sites
- The number of net completions in the monitoring year

Each time the Housing Monitor is produced it updates the preceding one by:

- Adding in new permissions given in the subject year (April 1 March 31)
- Removing lapsed permissions (permissions previously granted but not implemented and during the year under consideration the permission expired);
- Identifying and recording the number of units on each site which have been built, together with a "running total" of completions (where appropriate) on those sites that are under construction;
- Removing sites from the list that have been fully completed in the previous year.

Site Types

"Previously Developed Land" (PDL) – as per the definition in the National Planning Policy Framework (NPPF), can also be referred to as "Brownfield" land (see extract from the NPPF in Appendix D of this document).

"Greenfield" – sites that do not fall within the definition of previously developed land (see Appendix D for a fuller description of what constitutes Greenfield land).

3. Completions

3.1. Number of dwellings completed each year from 1 April 2011

Figure 1 - Completions 2011/12 - 2019/20 1200 1000 **Number of Dwellings** 200 2011/12 2012/13 2013/14 2014/15 2015/16 2016/17 2017/18 2018/19 2019/20 Year → Actual Number of Dwellings Completed Average for Plan Period 2011/12- 2019/20 (620 Dwellings)

Page | 6

3.2 Table 1 - Number of Dwellings Completed during the Plan Period

Year	Actual Number of Dwellings Completed
2011/12	425
2012/13	306
2013/14	411
2014/15	428
2015/16	688
2016/17	1,010
2017/18	863
2018/19	699
2019/20	752
Total	5,582
Average for period 2011-2020	620

3.3 Assessment against the Local Plan

The NPPF has placed a renewed emphasis on Local Authorities setting their own housing targets, using robust and the most up to date evidence to determine their local housing requirements. The Plan for Stafford Borough (adopted June 2014) sets the local housing requirement at 10,000 dwellings (2011-2031), with an annual requirement of 500 dwellings per annum.

Table 2 shows how this compares with the rate required for the whole plan period and the actual annual coverage.

Table 2 - Completion Rates

Plan Period	Completion Rate (Number of Dwellings/Year)
Annual Target (2011 - 2031)	500
Annual Completion Average (2011 - 2020)	620
Cumulative Completions (2011 - 2020)	5,582
Remaining Balance (2020 - 2031)	4,418

1.1. Completions by Sub Area

Figure 2 below gives a broad locational breakdown of completions on all sites from 1 April 2019 to 31 March 2020.

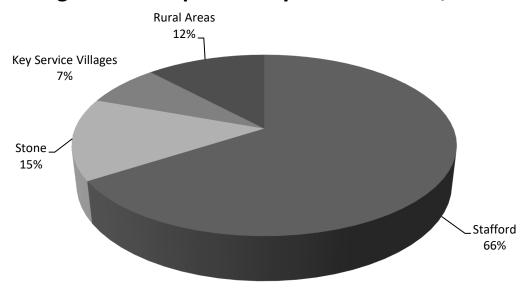


Figure 2 - Completions by Sub Area 2019/20

During the last monitoring year, 88% of total completions have been in the urban areas of Stafford and Stone and the Key Service Villages (KSV), with rural completions accounting for 12% of the total. This demonstrates an increase in rural completions from previous years. However, the majority of completions remain in the more sustainable settlements of the borough.

1.2. Completions by "Origin" of Completion

Figure 3 shows completions by origin of completion, i.e. the number of completions that occurred on either "Unallocated (Windfall)" or "Allocated" sites between 1 April 2019 and 31 March 2020.

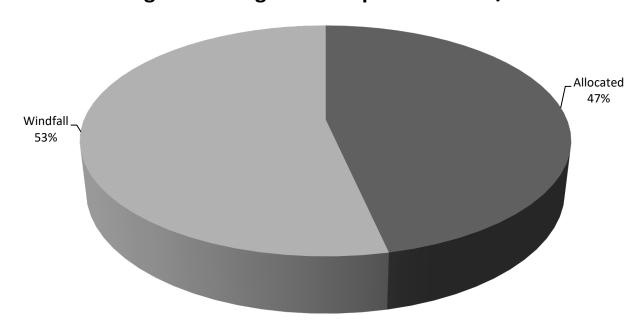


Figure 3 - Origin of Completions 2019/20

In 2019/20, unallocated (Windfall) sites account for 53% of completions. Due to Allocated sites (Strategic Development Locations) in the new Local Plan having permission and delivering housing completions, the figures this year have continued an increasing trend towards a greater percentage of completions on allocated sites.

1.3. Completions by Site Type

Figure 4 shows completions by site type, i.e. "Greenfield" or "Previously Developed Land" (PDL), between 1 April 2019 and 31 March 2020.

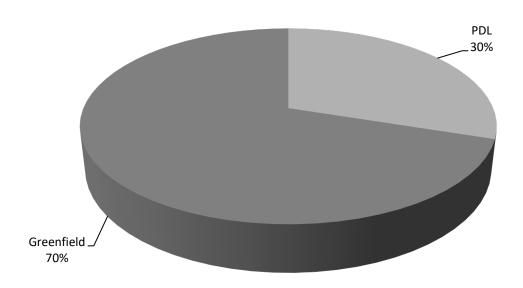


Figure 4 - Completions by Site Type 2019/20

During the last monitoring year 30% of development took place on Previously Developed Land. Since the start of the plan period, 45% of completions have been on PDL. A full breakdown of completions on PDL and Greenfield sites since the start of the Plan period is given below in Table 3.

Table 3 – Breakdown of Completions by Site Type

Year	Number of Completions on PDL Sites	Number of Completions on Greenfield Sites	Total Number of Completions	Percentage of Completions on PDL
2011/12	251	174	425	59%
2012/13	245	61	306	80%
2013/14	251	160	411	61%
2014/15	305	123	428	71%
2015/16	344	344	688	50%
2016/17	412	598	1,010	41%
2017/18	274	592	863	32%
2018/19	191	508	699	27%
2019/20	228	524	752	30%
Total	2,501	3,084	5,582	45%

2. Commitment Sites

Commitment sites are those which have a planning consent or consent subject to the completion of a Section 106 Agreement. Therefore, dwelling **units actually under construction** at the time this study was undertaken **are included**. Sites allocated in the Plan for Stafford Borough which do **not** currently have planning permission are **not included**. Table 4 shows each type of planning consent and the number of outstanding committed dwelling units, giving the Borough's total for 2019/2020.

Table 4 – Number of outstanding net commitments as at 31 March 2020

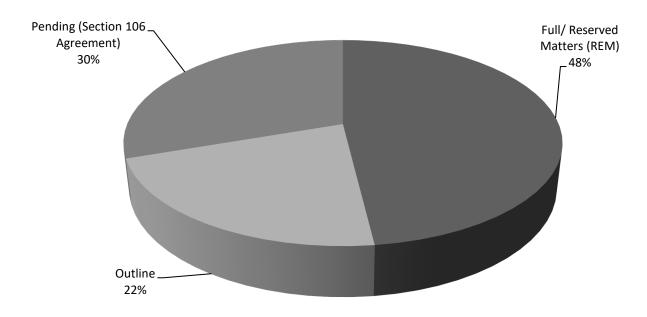
Consent Type	Outstanding Committed Units	Percentage of Total
Full/ Reserved Matters (REM)	2,904	48%
Outline	1,287	22%
Pending (Section 106 Agreement)	1,829	30%
Total	6,020	100%

A planning permission (17/25759/OUT) relating to a site at Blackies Lane, adjacent to the Stone settlement boundary, is
currently the subject of appeal. At the time of writing the Planning Inspector had not yet determined this appeal. This permission
would see the delivery of 20 dwellings. As such this permission have not been included in the above planning commitment
data. Once this situation has been resolved future editions of this report will update the data as necessary.

2.1. Outstanding Commitments by Planning Status

Figure 5 provides a breakdown of housing commitments by planning status as at 31 March 2020.

Figure 5 - Outstanding Commitments Planning
Status at 31 March 2020



Key:

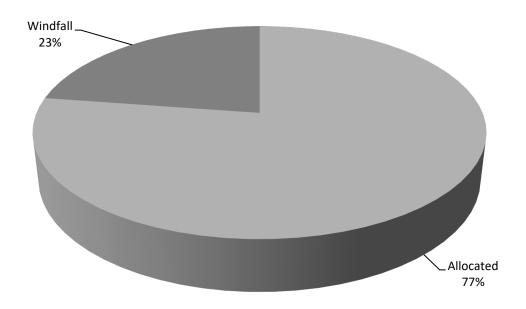
Full / REM = Full planning consent / reserved matters
Outline = Outline permission

Pending S106 = Pending completion of planning obligation under Section 106 of the Town & Country Planning Act 1990

2.2. Outstanding Commitments by Origin of Commitment

Figure 6 shows the origin (i.e. whether it is an allocated or a windfall site) of housing commitments as at 31 March 2020. This highlights that allocated sites within the Local Plan account for a significant portion of the 2020 commitments.

Figure 6 - Origin of Outstanding Commitments at 31 March 2020

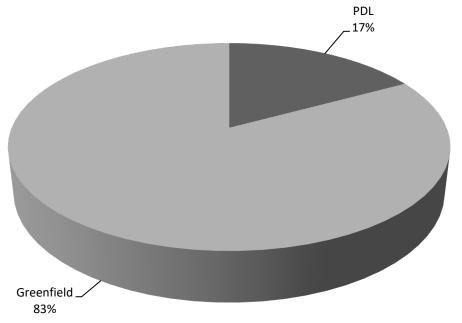


Please note: The allocated commitments only include those parts of the sites which have received planning permission (See Section 5).

2.3. Outstanding Commitments by Site Type

Figure 7 shows the outstanding commitments by site type as at 31 March 2020. Of the outstanding commitments, 17% are on Previously Developed Land (PDL) and 83% are on Greenfield sites. Figure 7 can be compared to Figure 4 above, which shows completions this year, by site type.

Figure 7 - Outstanding Commitments by Site Type at 31 March 2020



Outstanding Commitments by Year

Figure 8 illustrates the number of net outstanding commitments (with planning permission or resolution to grant subject to s106 agreement) as of the 31 March for each year so far this plan period.

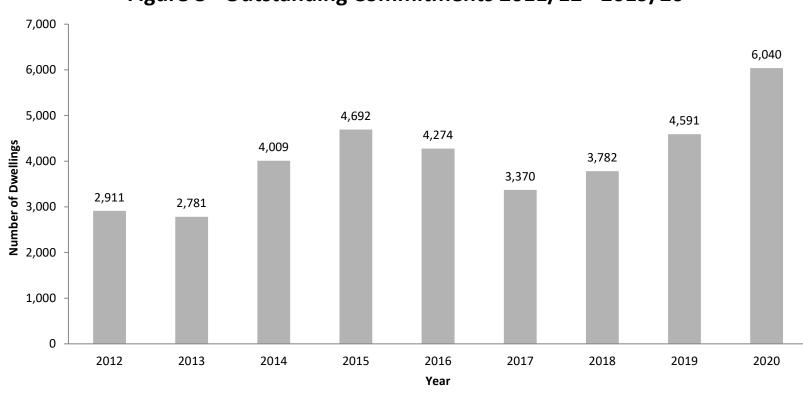


Figure 8 - Outstanding Commitments 2011/12 - 2019/20

3. Local Plan Allocations

The complete list of Local Plan allocations, their delivery timescales and the quantum of development is set out below. The tables include a row for the 'Remaining Allocation' which are sites that have not been granted planning permission but are allocated for residential development in the Local Plan. The '5 year supply total' at the bottom of the tables indicates the number of houses that will be delivered over the next 5 years for each site.

Northern SDL

Land North of Beaconside

- 1. Outline Planning permission granted for 409 houses (10/13362/OUT)
- 2. Reserved matters permission granted for 257 dwellings (13/18533/REM)
- 3. Reserved matters permission granted for 152 dwellings (14/20781/REM)
- 4. Full Planning permission granted for 66 dwellings (14/21007/FUL)
- 5. Outline Planning permission granted for 700 houses, (16/24595/OUT)
- 6. Reserved matters permission granted for 100 houses (18/28182/REM)

Northern Stafford SDL Total - 3,100

Year	14/15 Compl -etions	15/16 Compl -etions	16/17 Compl -etions	17/18 Compl -etions	18/19 Compl -etions	19/20 Compl -etions	20/ 21	21/ 22	22/ 23	23/ 24	24/ 25	25/ 26	26/ 27	27/ 28	28/ 29	29/ 30	30/ 31	Total
Land North of Beaconside (13/18533/REM)	44	56	72	43	31	11												257
Land North of Beaconside (14/20781/REM)					13	76	38	25										152
Land North of Beaconside (14/21007/FUL)						10	31	25										66
Land North of Beaconside (16/24595/OUT)						0	0	30	65	65	65	65	75	75	85	85	90	700
Land North of Beaconside (18/28182/REM and 16/24595/OUT)					10	33	35	22										100
Land North of Beaconside						0	0	60	120	120	120	120	120	120	120	120	120	1,825*

Year	14/15 Compl -etions	15/16 Compl -etions	16/17 Compl -etions	17/18 Compl -etions	18/19 Compl -etions	19/20 Compl -etions	20/ 21	21/ 22	22/ 23	23/ 24	24/ 25	25/ 26	26/ 27	27/ 28	28/ 29	29/ 30	30/ 31	Total
(16/25450/OUT)																		
5 Year Supply Total							104	162	185	185	185							821

Western Stafford SDL

Western Stafford SDL

Former Castleworks

- Reserved matters permission granted for 80 dwellings (18/29160/FUL).
- Permission for 24 dwellings is included in the 'remaining allocation' at the bottom of the table as it was permitted after 31.3.20 (19/30343/FUL)

Land South of Doxey Road

Full planning permission for 174 dwellings granted (14/20425/FUL and 16/24740/FUL).

Land at former Rugby practice pitches

• Full planning permission for 70 dwellings granted (17/26061/FUL)

Land at Burleyfields

• Outline planning permission for 1,500 dwellings with 442 having full permission (17/27731/FUL)

Western Stafford SDL Total - 2,200

Year	14/15 Compl -etions	15/16 Compl -etions	16/17 Compl -etions	17/18 Compl -etions	18/19 Compl -etions	19/20 Compl -etions	20/ 21	21/ 22	22/ 23	23/ 24	24/ 25	25/ 26	26/ 27	27/ 28	28/ 29	29/ 30	30/ 31	Total
Former Castleworks (18/29160/FUL)				4	29	23	24											80
Land South of Doxey Road (14/20425/FUL / 16/24740/FUL)			17	105	22	30												174
Former Rugby Practice Pitches (17/26061/FUL)					45	25												70
Land at Burleyfields (17/27731/FUL)					0	0	13	110	110	110	110	174	174	174	175	175	175	1,500
Remaining Allocation							24					100	100	100	52	·		376*
5 year Supply Total							61	110	110	110	110							501

Eastern Stafford SDL

Eastern Stafford SDL

Land South of Tixall Road

- 1. Outline planning permission granted for up to 262 dwellings (13/18697/OUT)
- 2. Reserved matters permission granted for 262 dwellings (16/24075/REM)

Land North of Tixall Road

- 1. Outline planning permission granted for up to 373 houses (13/18698/OUT)
- 2. Reserved matters permission granted for 361 dwellings (14/20318/REM)

Eastern Stafford SDL Total - 653

Year	14/15 Compl -etions	15/16 Compl -etions	16/17 Compl -etions	17/18 Compl -etions	18/19 Compl -etions	19/20 Compl -etions	20/ 21	21/ 22	22/ 23	23/ 24	24/ 25	25/ 26	26/ 27	27/ 28	28/ 29	29/ 30	30/ 31	Total
Land South of Tixall Road (16/24075/REM)				67	53	71	71											262
Land North of Tixall Road (14/20318/REM)		93	144	90	34													361
Remaining Allocation								30										30
5 year Supply Total							71	30										101

Stone SDL

Stone SDL

- Outline planning permission granted for 500 dwellings (13/19002/OUT)
- Reserved matters permission for access and landscaping for 200 dwellings (16/25155/REM)
- Reserved matters permission for appearance, landscaping, layout and scale for 198 dwellings (17/27052/REM)
- Reserved matters permission for 81 dwellings (18/28191/REM)
- Reserved matters for phases 2 and 3 pursuant to outline consent 13/19002/OUT (19/30440/REM)

Stone SDL Total - 500

Year	14/15 Compl -etions	15/16 Compl -etions	16/17 Compl -etions	17/18 Compl -etions	18/19 Compl -etions	19/20 Compl -etions	20/ 21	21/ 22	22/ 23	23/ 24	24/ 25	25/ 26	26/ 27	27/ 28	28/ 29	29/ 30	30/ 31	Total
Persimmon element (17/27052/REM)					56	61												117
Anwyl element (18/28191/REM)					21	26	34											81
Persimmon element (19/30440/REM)							55	55	55	55	55	27						302
5 year Supply Total							89	55	55	55	55							309

Table 5 - Summary of Allocated sites at 31 March 2020

SDL	Total Capacity (with Planning Permission)	Completions 2019/20	Total cumulative completions	Remaining capacity (with Planning Permission)	Remaining Allocation (without Planning permission)
Northern SDL	3,100	130	399	701	2,000 ¹
Western SDL	1,824	78	300	1,524	376
Eastern SDL	623	71	552	71	30
Stone SDL	500	87	164	336	0
Total	6047	366	1415	2,632	2,406

-

¹ The remaining 2,000 permitted on the Northern SDL are subject to the signing of the S106 Agreement. Upon the signing S106 the 2,000 dw in the "Remaining Allocation (without Planning Permission)" column will switch to the "Remaining capacity (with Planning Permission)" column.

4. Windfalls

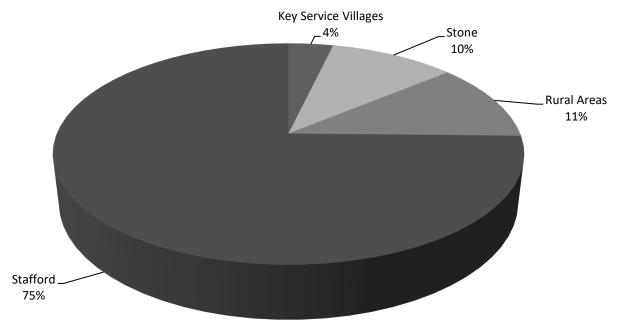
Sites that come forward through the planning application process without having been previously allocated in the Local Plan comprise windfall provision - by means of infill, conversion or redevelopment - and are an important numerical contributor to the provision of new dwellings.

The rate at which "windfall" sites come forward is influenced by many factors including market demand and the release of sites previously in non-residential use. It is important to monitor windfall provision as an assessment of past trends, and to be able to derive some indication as to likely future supply.

4.1. New Windfall Permissions by Geographical Location

Figure 9 provides a breakdown of residential windfall permissions granted from 1 April 2019 to 31 March 2020 by geographical area. The analysis shows that 89% of dwellings were granted planning permission in the urban areas of Stafford, Stone or the Key Service Villages.

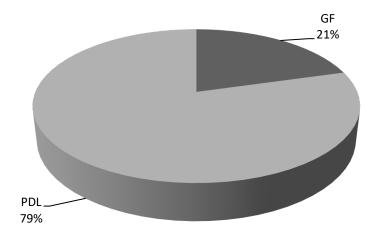




4.2. New Windfall Permissions by Site Type

Figure 10 provides a breakdown of residential windfall permissions granted from 1 April 2019 to 31 March 2020 by site type. Recent monitoring years have shown an increase in permissions being granted on PDL sites when compared to monitoring years earlier in the plan period.

Figure 10 - New Windfall Permissions 2019/20 by Site Type



Note: Conversions of existing, former agricultural buildings as well as residential gardens are included as "Greenfield" sites. A large proportion of rural dwellings granted through windfall permissions this year on Greenfield sites were conversions of existing and former agricultural buildings. Insofar as the permissions granted on Previously Developed Land (PDL) are concerned, these comprise land generally classed as having been developed previously (i.e. brownfield), for example former garages, industrial premises etc.

5. Sites with Planning Permission

Key to Tables in Appendices A to C

Development Type MX – Mix

CR – Conversion from Residential NB – New Build

CO – Change of Use from Other Use DC – Dwelling Conversion

CE – Change of Use from Employment (B1-B8) CU – Change of Use

NC – Not a Conversion or Change of Use RN – Renewal

Development Tenure

MH - Market Housing

AH – Affordable Housing

Recycled: Greenfield/ Previously Developed Land (PDL) Type

G - Greenfield Site

GL – Garden Land

FE – Former Employment

FR – Former Residential

O – Other PDL

Approval Types

OUT - Outline Planning Permission

POR - Residential Prior Approval from Office Use

FUL – Full Planning Permission

PRR – Residential Prior Approval from Retail Use

EXT – Extension of Time

EXTF – Extension of Time on Full planning application

EXTO – Extension of Time on Outline planning application

AMN - Non material Amendment

COU - Change of Use

LDC – Lawful Development Certificate (existing)

POTH – Prior approvals Other

NOTH – Notifications Other

PAR – Residential prior approval (from Agricultural buildings)

REM – Reserved Matters

Appendix A – Settlement Sites (windfall)

STAFFORD SITES

ADDRESS	SETTLEMENT	RECYCLED	PLANNING APPLICATION NO.	DECISION DATE	PROPOSAL	DEVELOPMENT TENURE	DEVELOPMENT TYPE	GROSS NUMBER PROPOSED	GROSS COMPLETIONS TO DATE	GROSS BALANCE REMAINING	NET COMPLETIONS 2019 - 2020
LAND SITUATED OFF BEECHCROFT AVENUE	STAFFORD	G	17/26746/FUL	06/10/2017	ERECTION OF FOUR, TWO BEDROOM APARTMENTS	МН	NC	4	0	4	0
LAND REAR OF 152 RICKERSCOTE ROAD	STAFFORD	O	17/25872/FUL	21/06/2017	CONSTRUCTION OF DETACHED BUNGALOWS AND DORMER BUNGALOWS	МН	NC	4	0	4	0
LAND AT 16-18 PARK AVENUE	STAFFORD	FR	14/20084/REM	22/05/2014	DEMOLITION OF EXISTING BUILDINGS, CONSTRUCTION OF SIX APARTMENTS, ACCESS, PARKING TO REAR	МН	NC	6	0	6	0
LAND ADJACENT TO WOOTTON DRIVE	STAFFORD	G	13/19001/FUL 16/24006/FUL	02/04/2015	EIGHT TWO BED & SIX THREE BED HOUSES WITH ASSOCIATED WORKS	МН	NB	14	14	0	5

ADDRESS	SETTLEMENT	RECYCLED	PLANNING APPLICATION NO.	DECISION DATE	PROPOSAL	DEVELOPMENT TENURE	DEVELOPMENT TYPE	GROSS NUMBER PROPOSED	GROSS COMPLETIONS TO DATE	GROSS BALANCE REMAINING	NET COMPLETIONS 2019 - 2020
GLEBELANDS COURT, PENKVALE ROAD	STAFFORD	0	13/19568/FUL	19/06/2014	DEMOLISH EXISTING BUILDINGS, THREE STOREY APARTMENT BLOCK WITH 18 X TWO BED APRTMENTS AND 2 TWO-STOREY TERRACES WITH 5 X 2/3 BED HOUSES	МН	NB	23	0	23	0
CC4 GREENGATE STREET, STAFFORD, STAFFORDSHIRE. T16 2HN	STAFFORD	FE	18/29731/FUL	13/02/2019	CONVERSION OF 1, 2ND, 3RD FLOORS ABOVE RETAIL UNIT TO PROVIDE EIGHT RESIDENTIAL APARTMENTS	МН	DC	8	0	8	0
36 ROWLEY STREET, STAFFORD, STAFFORDSHIRE. ST16 2RH	STAFFORD	FR	15/21724/COU	27/05/2015	CHANGE OF USE OF EXISTING BUILDING FROM STUDENT ACCOMMODATION INTO EIGHT INDIVIDUAL BEDSITS	МН	CU	8	8	0	7
RICKERSCOTE ARMS, RICKERSCOTE ROAD, STAFFORD. ST17 4EX	STAFFORD	0	17/26277/FUL	22/09/2017	APPLICATION FOR THE DEMOLITION OF A PUBLIC HOUSE, THE ERECTION OF 11 DWELLINGS AND THE CONSTRUCTION	МН	RN	11	9	2	2

ADDRESS	SETTLEMENT	RECYCLED	PLANNING APPLICATION NO.	DECISION DATE	PROPOSAL	DEVELOPMENT TENURE	DEVELOPMENT TYPE	GROSS NUMBER PROPOSED	GROSS COMPLETIONS TO DATE	GROSS BALANCE REMAINING	NET COMPLETIONS 2019 - 2020
					OF AN ACCESS DRIVE						
LAND AT FORMER CARERS CENTRE, AUSTIN FRIARS, STAFFORD, STAFFORDSHIRE	STAFFORD	0	18/29526/OUT	21/12/2018	EIGHT APARTMENTS, ACCESS, DRYING AREA, PARKING AND ASSOCIATED WORKS	МН	CU	8	0	8	0
LAND AT GEORGE STREET PRESS AND CAR PARK, FANCY WALK, STAFFORD, STAFFORDSHIRE	STAFFORD	FE	15/22060/FUL	11/04/2016	CONVERSION OF MILL BUILDING TO CREATE TWENTY TWO-BEDROOM APARTMENTS WITH ASSOCIATED CAR PARKING	МН	CU	20	0	20	0
2-18 PRINCES STREET AND 1-3 MOUNT STREET, STAFFORD, STAFFORDSHIRE. ST16 2BN	STAFFORD	FE	15/23410/POR	09/03/2016	CHANGE OF USE FROM OFFICE B1A TO RESIDENTIAL C3 TO PROVIDE 17 UNITS	МН	CU	17	0	17	0
14 BELLASIS STREET STAFFORD STAFFORDSHIRE ST16 3DD	STAFFORD	FR	16/24228/FUL	08/07/2016	CONVERSION OF END TERRACED HOUSE INTO TWO FLATS	МН	CU	2	2	0	1
SECOND FLOOR 4 CHAPEL STREET STAFFORD STAFFORDSHIRE	STAFFORD	FE	19/30859/POR	10/09/2019	PRIOR APPROVAL - CHANGE OF USE OF OFFICE USE (CLASS B1(A)) TO DWELLINGS (CLASS C3) - 19	МН	CU	19	19	0	19

ADDRESS	SETTLEMENT	RECYCLED	PLANNING APPLICATION NO.	DECISION DATE	PROPOSAL	DEVELOPMENT TENURE	DEVELOPMENT TYPE	GROSS NUMBER PROPOSED	GROSS COMPLETIONS TO DATE	GROSS BALANCE REMAINING	NET COMPLETIONS 2019 - 2020
LAND AT VALERIAN DRIVE STAFFORD STAFFORDSHIRE	STAFFORD	0	16/25348/FUL	21/06/2017	PROPOSED RESIDENTIAL DEVELOPMENT COMPRISING 24 DWELLINGS WITH CHANGE OF USE FROM RECREATION LAND TO RESIDENTIAL	МН	NB	24	0	24	0
ADJACENT TO 18 HUNTERS RIDE, MOSSPIT, STAFFORD, STAFFORDSHIRE	MOSS PIT	GL	18/29429/FUL	07/01/2019	ERECTION OF A SINGLE TWO- STOREY DWELLING	МН	NB	1	0	1	0
69-72 FOREGATE STREET STAFFORD STAFFORDSHIRE	STAFFORD	FE	19/31675/POR	11/02/2020	PRIOR APPROVAL - CHANGE OF USE OF OFFICE USE (CLASS B1(A) TO DWELLINGS (CLASS C3)) - 27 APARTMENTS	МН	CU	27	0	27	0

ADDRESS	SETTLEMENT	RECYCLED	PLANNING APPLICATION NO.	DECISION DATE	PROPOSAL	DEVELOPMENT TENURE	DEVELOPMENT TYPE	GROSS NUMBER PROPOSED	GROSS COMPLETIONS TO DATE	GROSS BALANCE REMAINING	NET COMPLETIONS 2019 - 2020
GLEBELANDS COURT PENKVALE ROAD MOSSPIT STAFFORD STAFFORDSHIRE ST17 9EY	STAFFORD	FR	17/25676/FUL	05/04/2017	RESIDENTIAL DEVELOPMENT TO CREATE ONE 2- STOREY BLOCK OF THREE 2- BEDROOM FLATS	МН	RN	3	0	3	0
16 MARTIN STREET, STAFFORD, STAFFORDSHIRE. ST16 2LB.	STAFFORD	FE	16/24887/FUL	08/05/2017	CONVERSION OF EXISTING BUILDING INTO 17 APARTMENTS (SEE ALSO 16/24888/LBC)	МН	CU	17	0	17	0
LAND AT REAR OF 26 NEWPORT ROAD STAFFORD STAFFORDSHIRE	STAFFORD	GL	17/26361/FUL	12/07/2017	PROPOSED DETACHED DWELLING INCLUDING ACCESS, PARKING AN ANCILLARY WORKS	МН	NB	1	1	0	1
LAND AT 2-5 MARSTON ROAD STAFFORD STAFFORDSHIRE	STAFFORD	0	17/25965/FUL	26/07/2017	CONSTRUCT HOUSE FOR UP TO 12 IN MULTIPLE OCCUPANCY.	МН	NB	1	0	1	0

ADDRESS	SETTLEMENT	RECYCLED	PLANNING APPLICATION NO.	DECISION DATE	PROPOSAL	DEVELOPMENT TENURE	DEVELOPMENT TYPE	GROSS NUMBER PROPOSED	GROSS COMPLETIONS TO DATE	GROSS BALANCE REMAINING	NET COMPLETIONS 2019 - 2020
TRUVIEW, 12 SANDON ROAD, STAFFORD, STAFFORDSHIRE, ST16 3ES	STAFFORD	0	17/25523/OUT	22/08/2017	CONSTRUCT UP TO 11 APARTMENTS (OUTLINE)	МН	RN	11	0	11	0
LAND ADJACENT 1 EMBRY AVENUE STAFFORD STAFFORDSHIRE	STAFFORD	0	17/26084/FUL	11/08/2017	NEW TWO-STOREY DWELLING ATTACH TO 1 EMBRY AVENUE	МН	NB	1	0	1	0
LAND NEXT TO 7 EMBRY AVENUE STAFFORD STAFFORDSHIRE	STAFFORD	0	17/26107/FUL	08/08/2017	ONE NEW RESIDENTIAL TWO STOREY DWELLING ATTACHED TO EXISTING DWELLING KNOWN AS 7 EMBRY AVENUE	МН	NB	1	0	1	0
LAND BEHIND 1 OAK AVENUE WALTON ON THE HILL STAFFORD	STAFFORD	GL	17/26109/FUL	14/08/2017	NEW DWELLING	МН	NB	1	0	1	0
LAND ADJACENT 2 CLAREMONT GROVE CLAREMONT GROVE WESTERN DOWNS STAFFORD STAFFORDSHIRE	STAFFORD	GL	17/27175/FUL	04/09/2017	ERECTION OF DETACHED DWELLING	МН	NB	1	1	0	1

ADDRESS	SETTLEMENT	RECYCLED	PLANNING APPLICATION NO.	DECISION DATE	PROPOSAL	DEVELOPMENT TENURE	DEVELOPMENT TYPE	GROSS NUMBER PROPOSED	GROSS COMPLETIONS TO DATE	GROSS BALANCE REMAINING	NET COMPLETIONS 2019 - 2020
BRITISH TRUST OF CONSERVATION VOLUNTEERS FRIARS MILL FRIARS TERRACE STAFFORD STAFFORDSHIRE	STAFFORD	FE	17/26535/POTH	11/10/2017	PRIOR APPROVAL CHANGE OF USE FOR BUILDING OFFICE (CLASS B1) TO RESIDENTIAL (CLASS C3)	МН	CU	2	0	2	0
43 ECCLESHALL ROAD STAFFORD ST16 2SL	STAFFORD	FR	17/26235/OUT	15/11/2017	DEMOLITION OF EXISTING BUILDINGS; CONSTRUCT BUILDING TO ACCOMMODATE 7 APARTMENTS.	МН	NC	7	0	7	0
FRISBY AND COMPANY SOLICITORS 28 EASTGATE STREET STAFFORD STAFFORDSHIRE ST16 2LZ	STAFFORD	FC	17/25962/COU	22/12/2017	CHANGE OF USE FROM COMMERCIAL TO RESIDENTIAL BUILDING	МН	CU	1	0	1	0
ULTIMATE INTERIORS, THE OLD BOILER HOUSE, 165 MARSTON ROAD, STAFFORD, STAFFORDSHIRE, ST16 3BS	STAFFORD	FE	18/28021/POTH	28/03/2018	PRIOR APPROVAL FOR CHANGE OF USE FROM A SHOP (A 1) TO A DWELLING (C3) WITH ASSOCIATED WORKS	МН	СП	1	0	1	0

ADDRESS	SETTLEMENT	RECYCLED	PLANNING APPLICATION NO.	DECISION DATE	PROPOSAL	DEVELOPMENT TENURE	DEVELOPMENT TYPE	GROSS NUMBER PROPOSED	GROSS COMPLETIONS TO DATE	GROSS BALANCE REMAINING	NET COMPLETIONS 2019 - 2020
BRITANNIA HOUSE, 6 - 7 EASTGATE STREET, STAFFORD, STAFFORDSHIRE, ST16 2NQ	STAFFORD	FE	18/28212/POR	16/03/2018	NOTIFICATION FOR PRIOR APPROVAL FOR PROPOSED CHANGE OF USE FROM OFFICE B1(A) TO DWELLINGHOUSE C3 (32 APARTMENTS)	МН	CU	32	32	0	32
STAFFORDSHIRE POLICE HEADQUARTERS, CANNOCK ROAD, STAFFORD	STAFFORD	FE	18/27849/FUL	20/06/2018	RESIDENTIAL DEVELOPMENT OF 141 DWELLINGS, INCLUDING BALANCING POND, PLAY AND OPEN SPACE AND ASSOCIATED INFRASTRUCTURE.	МН	MX	141	80	61	57
LAND OFF FAIRWAY LITTLEWORTH STAFFORD STAFFORDSHIRE ST17 4NH	STAFFORD	FE	18/28423/OUT	30/04/2019	OUTLINE PLANNING PERMISSION FOR UP TO 430 DWELLINGS, LOCAL RETAIL UNITS UP TO 575 SQ M A1/A2/A3 OR A5 OF FLOOR SPACE.	МН/АН	CU	430	0	430	0
20 BEVERLEY DRIVE, TRINITY FIELDS, STAFFORD, STAFFORDSHIRE, ST16 1RR	STAFFORD	GL	18/27967/OUT	01/05/2018	CONSTRUCTION OF NEW TWO STOREY DETACHED THREE BEDROOMED FIVE PERSON	МН	NB	1	0	1	0

ADDRESS	SETTLEMENT	RECYCLED	PLANNING APPLICATION NO.	DECISION DATE	PROPOSAL	DEVELOPMENT TENURE	DEVELOPMENT TYPE	GROSS NUMBER PROPOSED	GROSS COMPLETIONS TO DATE	GROSS BALANCE REMAINING	NET COMPLETIONS 2019 - 2020
					DWELLING WITH TWO PARKING SPACES PLUS TWO ADDITIONAL SPACES FOR EXISTING THREE BEDROOMED HOUSE						
LAND ADJACENT 8 RADFORD BANK	STAFFORD	G	15/22513/REM	20/08/2015	DETACHED TWO STOREY HOUSE WITH LINKED GARAGE	МН	NC	1	0	1	0
MONSOON ACCESSORIZE, 14 GAOLGATE STREET, STAFFORD, ST16 2BQ	STAFFORD	FE	18/28353/LDCP	18/06/2018	LAWFUL DEVELOPMENT CERTIFICATE PROPOSED CHANGE OF FIRST AND SECOND FLOORS FROM RETAIL CLASS A1 TO CLASS C3 RESIDENTIAL	МН	CU	2	0	2	0
24A MARSTON ROAD, STAFFORD, STAFFORDSHIRE	STAFFORD	FE	18/28411/FUL	15/06/2018	COU FROM STORAGE ON THE FIRST AND SECOND FLOORS INTO 2 DWELLINGS	МН	CU	2	0	2	0
LAND AT PORTAL ROAD, BEACONSIDE, STAFFORD, STAFFORDSHIRE	STAFFORD	0	17/25983/FUL	09/08/2018	CONSTRUCTION OF 16 DWELLINGS	АН	RN	16	16	0	16

ADDRESS	SETTLEMENT	RECYCLED	PLANNING APPLICATION NO.	DECISION DATE	PROPOSAL	DEVELOPMENT TENURE	DEVELOPMENT TYPE	GROSS NUMBER PROPOSED	GROSS COMPLETIONS TO DATE	GROSS BALANCE REMAINING	NET COMPLETIONS 2019 - 2020
PROPOSED FLAT 11 BRIDGE STREET, STAFFORD, STAFFORDSHIRE	STAFFORD	FR	18/28830/COU	06/08/2018	CONVERSION OF FIRST AND SECOND FLOOR OF BUILDING TO BEDSIT/ STUDIOS (CLASS C4)	МН	DC	6	0	6	0
GARAGES, WEST WAY, HIGHFIELDS, STAFFORD, STAFFORDSHIRE	STAFFORD	0	18/28296/FUL	17/08/2018	DEMOLITION OF GARAGES AND CONSTRUCTION OF 7 HOUSES	АН	RN	7	0	7	0
LAND AT WOODLANDS ROAD, TRINITY FIELDS, STAFFORD	STAFFORD	FR	16/25385/FUL	10/11/2017	DEMOLITION OF EXISTING DWELLINGS - 40 NEW DWELLINGS	АН	RN	40	40	0	16
FORMER BT SUB STATION, STONE ROAD	STAFFORD	0	18/28932/LDC	09/12/2010	NEW BUNGALOW	МН	CU	1	0	1	0
LAND REAR OF FORMER BROWSE ANTIQUE 15 SANDON ROAD, STAFFORD, STAFFORDSHIRE	STAFFORD	FE	18/27978/FUL	10/09/2018	DEMOLISH BUILDINGS; ERECT 23 DWELLINGS COMPRISING 8 NO 3 BEDROOM HOUSES, 9 NO 1 BEDROOM FLATS, 6 NO 2 BEDROOM FLATS WITH ASSOCIATED CAR PARKING, LANDSCAPING AND ACCESS ROADS	АН	MX	23	0	23	0

ADDRESS	SETTLEMENT	RECYCLED	PLANNING APPLICATION NO.	DECISION DATE	PROPOSAL	DEVELOPMENT TENURE	DEVELOPMENT TYPE	GROSS NUMBER PROPOSED	GROSS COMPLETIONS TO DATE	GROSS BALANCE REMAINING	NET COMPLETIONS 2019 - 2020
20 PRINCES STREET, STAFFORD, ST16 2BT	STAFFORD	0	18/28638/FUL	10/07/2018	NEW ACCESS TO GROUND FLOOR, ALTERATION TO WINDOWS AT FIRST FLOOR AND CHANGE OF USE AT FIRST FLOOR FROM ANCILLARY TO 3 NUMBER ONE BED FLATS	МН	CU	3	0	3	0
99 & 101 WESTON ROAD, STAFFORD, STAFFORDSHIRE, ST16 3RS	STAFFORD	FR	18/29173/FUL	17/12/2018	CONVERSION OF FOUR RESIDENTIAL FLATS BACK INTO TWO SEMI- DETACHED RESIDENTIAL DWELLINGS (AMENDED ADDRESS)	АН	DC	2	2	0	-2
THE VILLAS 149-151 WESTON ROAD, STAFFORD, STAFFORDSHIRE, ST16 3RS	STAFFORD	FE	18/29288/FUL	18/01/2019	CHANGE OF USE FROM B1 TO TWO SEMI-DETACHED RESIDENTIAL DWELLINGS WITH FIRST FLOOR EXTENSION TO REAR OF EACH PROPERTY	МН	CU	2	2	0	2

ADDRESS	SETTLEMENT	RECYCLED	PLANNING APPLICATION NO.	DECISION DATE	PROPOSAL	DEVELOPMENT TENURE	DEVELOPMENT TYPE	GROSS NUMBER PROPOSED	GROSS COMPLETIONS TO DATE	GROSS BALANCE REMAINING	NET COMPLETIONS 2019 - 2020
63 ROWLEY STREET, STAFFORD, ST16 2RH	STAFFORD	FR	18/29448/COU	18/02/2019	CHANGE OF USE FROM RESIDENTIAL PROPERTY C3 TO 7 BED HMO (SUI GENERIS) INCLUDING CONVERSION OF OUTBUILDING AND ADDITION OF NEW DOOR AND WINDOWS	МН	CU	1	1	0	0
74 CO OPERATIVE STREET, STAFFORD, ST16 3DA	STAFFORD	FE	18/29036/FUL	15/03/2019	DEMOLITION OF BUILDINGS; ERECTION OF THREE DWELLINGS; ACCESSES	МН	CU	3	0	3	0
CHETWYND CENTRE, 10 NEWPORT ROAD, STAFFORD	STAFFORD	0	18/28342/FUL	18/10/2018	PROPOSED CHANGE OF USE OF FORMER SCHOOL TO RESIDENTIAL USE AND TO A PERFORMING ARTS CENTRE WITH ASSOCIATED USES ALONG WITH THEN NEW BUILD HOUSES IN A TERRACE	МН	CU	32	0	32	0

ADDRESS	SETTLEMENT	RECYCLED	PLANNING APPLICATION NO.	DECISION DATE	PROPOSAL	DEVELOPMENT TENURE	DEVELOPMENT TYPE	GROSS NUMBER PROPOSED	GROSS COMPLETIONS TO DATE	GROSS BALANCE REMAINING	NET COMPLETIONS 2019 - 2020
FORMER STAFFORD COLLEGE ANNEX	STAFFORD	0	18/28772/OUT	03/06/2019	OUTLINE APPLICATION TO DEMOLISH EXISTING BUILDING AND BUILD 15 APARTMENTS	МН	CU	15	0	15	0
94 STONE ROAD, STAFFORD	STAFFORD	FR	17/26110/FUL	26/02/2019	SHELTERED APARTMENT SCHEME FOR RETIREMENT LIVING	MH/AH	DC	-1	0	-1	0
LAND AT RIVERWAY/LAMMASCOTE ROAD	STAFFORD	FE	18/28138/FUL	01/11/2018	ERECTION OF A 4 STOREY BUILDING COMPRISING 80 RESIDENTIAL APARTMENTS FOR OCCUPANTS AGED OVER 55 YEARS OLD	АН	CU	80	0	80	0
180 STONE ROAD STAFFORD STAFFORDSHIRE ST16 1NT	STAFFORD	FE	18/29414/FUL	17/04/2019	CHANGE OF USE FROM B1 TO C3 TO CONVERT THE FIRST FLOOR INTO A 1 BED FLAT AND THE GROUND FLOOR INTO GARAGING SUITABLE FOR TWO CARS	МН	CU	1	0	1	0

ADDRESS	SETTLEMENT	RECYCLED	PLANNING APPLICATION NO.	DECISION DATE	PROPOSAL	DEVELOPMENT TENURE	DEVELOPMENT TYPE	GROSS NUMBER PROPOSED	GROSS COMPLETIONS TO DATE	GROSS BALANCE REMAINING	NET COMPLETIONS 2019 - 2020
19 ST JOHNS AMBULANCE LICHFIELD ROAD STAFFORD ST17 4LJ	STAFFORD	FE	19/29843/FUL	12/04/2019	RE-ESTABLISH RESIDENTIAL C3 USE FROM UNAUTHORISED B1 OFFICE USE. INTERNAL BUILDINGS WORKS ONLY.	МН	CU	1	1	0	1
LAND ADJACENT TO 38 ROWLEY GROVE ROWLEY GROVE STAFFORD STAFFORDSHIRE	STAFFORD	GL	18/29376/FUL	01/05/2019	ERECTION OF A NEW 2 BED DETACHED PROPERTY. BUILT OVER TWO FLOORS, WITH THE ADDITION OF A GARDEN BASEMENT STORAGE (TAKING ACCOUNT OF THE STEPPED SITE) AND ACCESSIBLE STORAGE IN THE LOFT SPACE.	МН	NB	1	0	1	0

ADDRESS	SETTLEMENT	RECYCLED	PLANNING APPLICATION NO.	DECISION DATE	PROPOSAL	DEVELOPMENT TENURE	DEVELOPMENT TYPE	GROSS NUMBER PROPOSED	GROSS COMPLETIONS TO DATE	GROSS BALANCE REMAINING	NET COMPLETIONS 2019 - 2020
WATER TOWER ST GEORGES PARKWAY STAFFORD STAFFORDSHIRE	STAFFORD	0	19/29943/FUL	08/05/2019	RESTORE AND CONVERT AN EXISTING VICTORIAN ERA WATER TOWER TO A SINGLE FAMILY RESIDENTIAL UNIT. THERE WILL BE NO CHANGES TO THE EXTERIOR FACADE OF THE BUILDING UNDER ANY CIRCUMSTANCES AND WE WILL BE RESTORING THE FACADE AND WINDOWS. THE INTERIOR WILL BE CO	МН	CU	1	0	1	0
LAND OFF MORTON ROAD STAFFORD STAFFORDSHIRE	STAFFORD	GL	19/30317/FUL	26/06/2019	PROPOSED ERECTION OF TWO DETACHED DWELLINGS; ACCESS AND PARKING	МН	NB	2	0	2	0
LAND ADJACENT TO 27 RADFORD BANK STAFFORD ST17 4PJ	STAFFORD	GL	19/30329/REM	14/06/2019	RESERVED MATTERS FOR ONE DETACHED DWELLING FOR APPEARANCE, LANDSCAPING, LAYOUT AND SCALE.	МН	NB	1	0	1	0

ADDRESS	SETTLEMENT	RECYCLED	PLANNING APPLICATION NO.	DECISION DATE	PROPOSAL	DEVELOPMENT TENURE	DEVELOPMENT TYPE	GROSS NUMBER PROPOSED	GROSS COMPLETIONS TO DATE	GROSS BALANCE REMAINING	NET COMPLETIONS 2019 - 2020
FLOORS 2 AND 3 GREYFRIARS HOUSE GREYFRIARS STAFFORD STAFFORDSHIRE ST16 2SE	STAFFORD	FE	19/30749/POR	21/08/2019	PRIOR APPROVAL - CHANGE OF USE OF FLOORS 2 AND 3 FROM OFFICE USE (CLASS B1A) TO RESIDENTIAL (CLASS C3)	МН	CU	34	0	34	0
41 TALBOT ROAD FOREBRIDGE STAFFORD ST17 4DQ	STAFFORD	FR	19/30599/FUL	12/09/2019	SUB-DIVISION OF AN EXISTING FOUR BEDROOM HOUSE TO FORM TWO TWO-BEDROOM SELF CONTAINED FLATS AND ONE ONE-BEDROOM STUDIO FLAT	МН	DC	3	3	0	2
50-51 PEEL TERRACE STAFFORD ST16 3HE	STAFFORD	FR	19/31132/FUL	29/10/2019	REVERT ONE SINGLE DWELLING BACK INTO TWO SEPARATE DWELLINGS	МН	DC	2	2	0	1

ADDRESS	SETTLEMENT	RECYCLED	PLANNING APPLICATION NO.	DECISION DATE	PROPOSAL	DEVELOPMENT TENURE	DEVELOPMENT TYPE	GROSS NUMBER PROPOSED	GROSS COMPLETIONS TO DATE	GROSS BALANCE REMAINING	NET COMPLETIONS 2019 - 2020
RECORD OFFICE 17 EASTGATE STREET STAFFORD ST16 2LZ	STAFFORD	0	19/30539/FUL	05/07/2019	NEW EXTENSION AND REMODELLING OF THE STAFFORDSHIRE RECORDS OFFICE AND WILLIAM SALT LIBRARY INCLUDING DEMOLITION OF EXISTING MODERN EXTENSION TO THE WILLIAM SALT LIBRARY, NEW SINGLE STOREY ENTRANCE AND EXHIBITION SPACE, 3 STOREY STRONG ROOM EXTENSION, AND	МН	CU	1	0	1	0
THE OLD LIBRARY THE GREEN STAFFORD STAFFORDSHIRE	STAFFORD	0	18/29663/FUL	29/01/2020	CONVERSION OF EXISTING BUILDING TO 2 APARTMENTS AND BAR/RESTAURANT ON THE GROUND FLOOR AND 8 APARTMENTS ON THE FIRST FLOOR	МН	CU	10	0	10	0

ADDRESS	SETTLEMENT	RECYCLED	PLANNING APPLICATION NO.	DECISION DATE	PROPOSAL	DEVELOPMENT TENURE	DEVELOPMENT TYPE	GROSS NUMBER PROPOSED	GROSS COMPLETIONS TO DATE	GROSS BALANCE REMAINING	NET COMPLETIONS 2019 - 2020
PUBLIC HOUSE PRINCESS ROYAL 68 SANDON ROAD STAFFORD ST16 3HF	STAFFORD	0	17/27754/FUL	19/06/2019	DEMOLITION OF FORMER PUBLIC HOUSE AND CONSTRUCTION OF SIX 3-STOREY HOUSES.	МН	CU	6	0	6	0
			TOTAL		·	·		1146	233	913	161

STONE SITES

ADDRESS	SETTLEMENT	RECYCLED	PLANNING APPLICATION NO.	DECISION DATE	PROPOSAL	DEVELOPMENT TENURE	DEVELOPMENT TYPE	GROSS NUMBER PROPOSED	GROSS COMPLETIONS TO DATE	GROSS BALANCE REMAINING	NET COMPLETIONS 2019 - 2020
FORMER STONE RUGBY CLUB	STONE	FE	14/20190/REM	29/08/2014	DETAILS OF ACCESS, APPEARANCE, LAYOUT, SCALE & LANDSCAPING FOR RESIDENTIAL DEVELOPMENT PURSUANT TO PERMISSION 12/16981/OUT	МН/АН	CE	73	73	0	1
LAND AT 51 ALEXANDRA STREET	STONE	G	18/27927/FUL	16/07/2018	PROPOSED NEW DETACHED DWELLING ON VACANT SITE	МН	NC	1	0	1	0
LAND BETWEEN COMMON LANE AND ECCLESHALL ROAD, STONE	STONE	G	15/22862/REM	06/01/2016	RESERVED MATTERS ON PERMISSION 14/20854/OUT - APPEARANCE (EXCLUDING EXTERNAL MATERIALS), LAYOUT AND SCALE - 92 DWELLINGS	MH/AH	NB	92	92	0	2
WHITEBRIDGE LANE, STONE, STAFFORDSHIRE	STONE	FE	17/27651/REM	15/06/2018	ERECTION OF ELEVEN 3 AND 4 BEDROOM DETACHED DWELLINGS AND GARAGES TOGETHER WITH ACCESS ROAD, SEWERS AND ASSOCIATED EXTERNAL WORKS	МН	CU	11	11	0	11

ADDRESS	SETTLEMENT	RECYCLED	PLANNING APPLICATION NO.	DECISION DATE	PROPOSAL	DEVELOPMENT TENURE	DEVELOPMENT TYPE	GROSS NUMBER PROPOSED	GROSS COMPLETIONS TO DATE	GROSS BALANCE REMAINING	NET COMPLETIONS 2019 - 2020
2 AIRDALE ROAD	STONE	G	15/21939/FUL	30/04/2015	DEVELOPMENT CONSISTING OF 2 NO. DETACHED DWELLINGS	МН	NB	2	1	1	0
LAND REAR OF 207 NEWCASTLE ROAD, STONE, STAFFORDSHIRE	STONE	GL	20/31788/FUL	20/03/2020	PROPOSED RESIDENTIAL DEVELOPMENT FOR ONE AND HALF STOREY DWELLING AND ATTACHED GARAGE	МН	NB	1	0	1	0
LAND REAR OF 82 MANOR RISE WALTON STONE STAFFORDSHIRE	STONE	GL	18/29820/REM	05/04/2019	RESERVED MATTERS FOR TWO SEMI DETACHED DWELLINGS FOR ACCESS, APPEARANCE, LANDSCAPING, LAYOUT AND SCALE.	МН	NB	2	0	2	0
11 LICHFIELD STREET, STONE, ST15 8NA	STONE	FR	16/24492/FUL	13/12/2016	FIRST AND SECOND FLOOR REAR EXTENSIONS; FORM TWO FLATS AND A BEDSIT; REINSTATEMENT OF TOP FLOOR WINDOW ON FRONT ELEVATION	МН	NB	3	3	0	3

ADDRESS	SETTLEMENT	RECYCLED	PLANNING APPLICATION NO.	DECISION DATE	PROPOSAL	DEVELOPMENT TENURE	DEVELOPMENT TYPE	GROSS NUMBER PROPOSED	GROSS COMPLETIONS TO DATE	GROSS BALANCE REMAINING	NET COMPLETIONS 2019 - 2020
ST JOHN'S CHURCH, GRANVILLE TERRACE, STONE, STAFFORDSHIRE. ST15 8DF	STONE	0	16/23671/FUL	10/08/2017	CONVERSION OF CHURCH AND ERECTION OF REAR TWO-STOREY EXTENSION (FOLLOWING DEMOLITION OF EXISTING SINGLE- STOREY EXTENSION) TO PROVIDE FIVE RESIDENTIAL UNITS AND THE ERECTION OF A 2.5 STOREY BUILDING FRONTING THE AVENUE TO PROVIDE FOUR APARTMENTS ON THE FORMER CHURCH CAR PARK (SEE ALSO 16/23672/LBC AND APP/Y3425/Y/16/3164144)	МН	MX	9	0	9	0
ST DOMINICS PRIORY BOARDING SCHOOL HALLAHAN HOUSE MOUNT ROAD STONE STAFFORDSHIRE ST15 8LJ	STONE	FR	18/28808/FUL	10/10/2018	CONVERSION FROM ST DOMINICS PRIORY BOARDING SCHOOL INTO GROUND FLOOR OFFICES AND FOUR SELF-CONTAINED APARTMENTS FOR RENTAL ON FIRST AND SECOND FLOOR	МН	CU	4	4	0	4

ADDRESS	SETTLEMENT	RECYCLED	PLANNING APPLICATION NO.	DECISION DATE	PROPOSAL	DEVELOPMENT TENURE	DEVELOPMENT TYPE	GROSS NUMBER PROPOSED	GROSS COMPLETIONS TO DATE	GROSS BALANCE REMAINING	NET COMPLETIONS 2019 - 2020
LAND ADJACENT TO 3 AIRDALE ROAD STONE STAFFORDSHIRE	STONE	FR	18/28034/FUL	26/03/2018	PROPOSED RESIDENTIAL DEVELOPMENT CONSISTING OF ONE DETACHED DWELLING WITH NEW ACCESS	МН	NC	1	1	0	1
3 THE FILLYBROOKS STONE STAFFORDSHIRE ST15 0DH	STONE	GL	17/27300/FUL	11/12/2017	ERECTION OF 2 NEW 2 BED BUNGALOWS IN CURTILAGE OF NO.3 FILLEYBROOKS	МН	NC	2	0	2	0
WOODVILLE , 158 OULTON ROAD, STONE, STAFFORDSHIRE, ST15 8DR	STONE	FR	17/27337/FUL	12/01/2018	CONVERSION AND ALTERATION OF EXISTING DWELLING TO FORM FIVE APARTMENTS AND ERECTION OF NEW DETACHED COACH HOUSE TO FORM ONE APARTMENT.	МН	DC	6	0	6	0
33A HIGH STREET STONE ST15 8AJ	STONE	FR	17/27496/FUL	14/02/2018	SUBDIVISION OF FIRST AND SECOND FLOOR TO FORM TWO FLATS	МН	DC	2	0	2	0
NATIONAL WESTMINSTER BANK, 75 HIGH STREET, STONE, STAFFORDSHIRE, ST15 8AD	STONE	0	18/28418/FUL	30/07/2018	CHANGE OF USE FROM A2 (BANK) AND SCHOOL (D1) TO MIXED USES RETAIL (A1) AND RESIDENTIAL (C3)	МН	CU	6	6	0	6

ADDRESS	SETTLEMENT	RECYCLED	PLANNING APPLICATION NO.	DECISION DATE	PROPOSAL	DEVELOPMENT TENURE	DEVELOPMENT TYPE	GROSS NUMBER PROPOSED	GROSS COMPLETIONS TO DATE	GROSS BALANCE REMAINING	NET COMPLETIONS 2019 - 2020
5 LICHFIELD STREET, STONE, ST15 8NA	STONE	0	18/28268/FUL	17/12/2018	PROPOSED ALTERATIONS TO SHOPFRONT, CONVERSION OF UPPER FLOORS TO FORM SELF CONTAINED FLAT AND NEW EXTERNAL STAIRCASE	МН	CU	1	0	1	0
STONE TOWN COUNCIL CAR PARK, CROWN STREET, STONE, ST15 8QN	STONE	0	18/28965/FUL	21/01/2019	PUBLIC HOUSE AND STUDIO THEATRE INCLUDING USE OF WHARFINGERS COTTAGE; OUTBUILDINGS; PARKING; ALTERATIONS	МН	CU	1	0	1	0
GANNETT 29 AIRDALE ROAD, STONE, ST15 8DP	STONE	FR	18/29307/FUL	04/03/2019	DEMOLITION OF EXISTING DWELLING AND PROPOSED REPLACEMENT DWELLING	МН	RN	1	0	1	0
LAND ADJACENT 13 STUART CLOSE NORTH STONE ST15 0JU	STONE	GL	19/30724/REM	14/08/2019	RESERVED MATTERS FOLLOWING OUTLINE APPLICATION ON 19/30057/OUT - ACCESS, APPEARANCE, LANDSCAPING, LAYOUT AND SCALE	МН	NB	2	0	2	0

ADDRESS	SETTLEMENT	RECYCLED	PLANNING APPLICATION NO.	DECISION DATE	PROPOSAL	DEVELOPMENT TENURE	DEVELOPMENT TYPE	GROSS NUMBER PROPOSED	GROSS COMPLETIONS TO DATE	GROSS BALANCE REMAINING	NET COMPLETIONS 2019 - 2020
LAND REAR OF 80 MANOR RISE WALTON STONE STAFFORDSHIRE	STONE	G	19/30611/FUL	23/07/2019	2 SEMI DETACHED DWELLINGS	МН	NB	2	0	2	0
LAND ADJACENT TO 11 FLAX CROFT STONE STAFFORDSHIRE	STONE	GL	19/30663/FUL	10/09/2019	PROPOSED DETACHED DORMER BUNGALOW	МН	NB	1	0	1	0
GRANVILLES 3 - 5 STATION ROAD STONE STAFFORDSHIRE ST15 8JP	STONE	Ο	19/31222/FUL	20/12/2019	CHANGE OF USE OF AREA HATCHED PINK FROM USE CLASS A3/A4 TO C3 WITH CAR PARKING AS SHOWN VIA AREA MARKED RIGHT OF WAY. AREA HATCHED ORANGE CHANGE OF USE FROM A4/A3 TO A1 AND MINOR CHANGES TO REAR ELEVATION, PROPOSED STAIRCASE AND INTERIOR SPATIAL LAYOUT.	МН	CU	1	0	1	0

ADDRESS	SETTLEMENT	RECYCLED	PLANNING APPLICATION NO.	DECISION DATE	PROPOSAL	DEVELOPMENT TENURE	DEVELOPMENT TYPE	GROSS NUMBER PROPOSED	GROSS COMPLETIONS TO DATE	GROSS BALANCE REMAINING	NET COMPLETIONS 2019 - 2020
13 HIGH ST STONE ST1	STONE	0	19/31257/FUL	09/03/2020	NEW EXTERNAL STAIRCASE, SPLITTING OF EXISTING GROUND FLOOR RETAIL UNIT (A1) INTO TWO RETAIL UNITS (A1) AND CHANGE OF USE OF UPPER FLOORS TO TWO RESIDENTIAL APARTMENTS (C3).	МН	CU	2	0	2	0
			TOTAL					226	191	35	28

KEY SERVICE VILLAGE SITES

ADDRESS	SETTLEMENT	RECYCLED	PLANNING APPLICATION NO.	DECISION DATE	PROPOSAL	DEVELOPMENT TENURE	DEVELOPMENT TYPE	GROSS NUMBER PROPOSED	GROSS COMPLETIONS TO DATE	GROSS BALANCE REMAINING	NET COMPLETIONS 2019- 2020
FORMER BT PREMISES, CLAREMONT ROAD	ECCLESHALL	FE	18/28628/FUL	17/08/2018	COU FROM INDUSTRIAL BUILDING TO DWELLING	МН	CE	1	1	0	1
74 AUDMORE ROAD	GNOSALL	G	18/29172/FUL	24/10/2018	ERECTION OF A DETACHED HOUSE AND ANCILLARY GARAGE WITH STUDIO ACCOMMODATION IN THE ROOF SPACE, AND FORMATION OF A VEHICULAR ACCESS	МН	NC	1	1	0	1
LAND BETWEEN CHASE VIEW FARM & ALMONBURY, PUDDLE HILL	HIXON	G	16/24280/FUL	02/11/2016	ERECTION OF TWO DWELLINGS	MH	NB	2	2	0	1
LAND AT ROCK HOUSE DRIVE	BARLASTON	G	14/20374/FUL	26/09/2014	FIVE NEW DWELLINGS	МН	NB	5	5	0	5

ADDRESS	SETTLEMENT	RECYCLED	PLANNING APPLICATION NO.	DECISION DATE	PROPOSAL	DEVELOPMENT TENURE	DEVELOPMENT TYPE	GROSS NUMBER PROPOSED	GROSS COMPLETIONS TO DATE	GROSS BALANCE REMAINING	NET COMPLETIONS 2019- 2020
LAND AT STAFFORD ROAD, ECCLESHALL	ECCLESHALL	G	15/22533/REM	25/11/2015	RESIDENTIAL DEVELOPMENT UP TO A MAXIMUM OF 130 DWELLINGS, PUBLIC OPEN SPACE, GREEN INFRASTRUCTURE AND ASSOCIATED WORKS. 16/23729/FUL - ADDITIONAL 8 DWELLINGS MAKING A TOTAL OF 138	MH/AH	NB	138	133	5	22
LAND ADJACENT TO NEW FARM, STAFFORD ROAD, WOODSEAVES, STAFFORD	WOODSEAVES	G	19/30281/FUL	15/08/2019	ERECTION OF FOUR TWO STOREY HOUSES	МН	NB	4	0	4	0
LAND ADJACENT TO 24 THE CROFT, OFF (SITE 2) CHURCH LANE, HIXON, STAFFORD	HIXON	G	14/20548/FUL	22/09/2015	THIRTY - 2, 3, AND 4 BEDROOM HOMES, TO INCLUDE AFFORDABLE HOUSING	МН/АН	NB	30	0	30	0

ADDRESS	SETTLEMENT	RECYCLED	PLANNING APPLICATION NO.	DECISION DATE	PROPOSAL	DEVELOPMENT TENURE	DEVELOPMENT TYPE	GROSS NUMBER PROPOSED	GROSS COMPLETIONS TO DATE	GROSS BALANCE REMAINING	NET COMPLETIONS 2019- 2020
LAND AT ELMS BUSINESS CENTRE MAIN ROAD GREAT HAYWOOD, STAFFORD	STAFFORD	FE	18/28018/FUL	21/11/2018	RESIDENTIAL DEVLEOPMENT (SIX UNITS) AT REAR OF ELMS BUSINESS CENTRE/ELMS LODGE/ELMS FARMHOUSE INCLUDING DEMOLITION OF ASBESTOS CLAD COMMERCIAL UNIT- RESUBMISSION OF 14/21329/FUL TO INCLUDE ACCESS ROUTE WITHIN RED EDGE	МН	NB	6	0	6	0
LAND OFF LITTLE TIXALL LANE, LICHFIELD ROAD, GREAT HAYWOOD	GREAT HAYWOOD	G	17/25920/REM	04/07/2017	RESERVED MATTERS ON PLANNING PERMISSION 14/20886/OUT ADDRESSING THE APPEARANCE, LANDSCAPING, LAYOUT AND SCALE	МН	NB	77	0	77	0
LAND REAR OF FERNWOOD, HIGHLOWS LANE, YARNFIELD, STONE, STAFFORDSHIRE	YARNFIELD	GL	15/22298/FUL	03/09/2015	DETACHED DWELLING ON LAND TO REAR OF HIGH LOWS LANE	МН	NB	1	0	1	0

ADDRESS	SETTLEMENT	RECYCLED	PLANNING APPLICATION NO.	DECISION DATE	PROPOSAL	DEVELOPMENT TENURE	DEVELOPMENT TYPE	GROSS NUMBER PROPOSED	GROSS COMPLETIONS TO DATE	GROSS BALANCE REMAINING	NET COMPLETIONS 2019- 2020
LAND ADJACENT TO OAK BARTON THE GREEN BARLASTON STOKE ON TRENT STAFFORDSHIRE	BARLASTON	GL	18/28598/REM	24/07/2018	DETACHED HOUSE AND DOUBLE GARAGE	МН	NB	1	1	0	1
15 AUDMORE ROAD GNOSALL STAFFORD ST20 0HA	GNOSALL	GL/FR	17/26557/REM	14/09/2017	RESERVED MATTERS ON APPLICATION 16/24213/OUT - ACCESS, APPEARANCE, LANDSCAPING, LAYOUT AND SCALE	МН	RN	5	0	5	0

ADDRESS	SETTLEMENT	RECYCLED	PLANNING APPLICATION NO.	DECISION DATE	PROPOSAL	DEVELOPMENT TENURE	DEVELOPMENT TYPE	GROSS NUMBER PROPOSED	GROSS COMPLETIONS TO DATE	GROSS BALANCE REMAINING	NET COMPLETIONS 2019- 2020
LAND AT ELMS BUSINESS CENTRE PHASE 2 MAIN ROAD GREAT HAYWOOD	GREAT HAYWOOD	FE	15/23140/FUL	11/08/2017	DEMOLISH EXISTING COMMERCIAL UNITS (MARKED 2 AND 3 ON SURVEY DRAWING), CHANGE OF USE OF EXISTING 2 STOREY BUILDING (MARKED 4 ON SURVEY DRAWING) TO CREATE 2 TWO- BEDROOM UNITS AND BUILD AN ADDITIONAL ATTACHED BLOCK OF 4 ONE-BEDROOM UNITS AND 4 TWO- BEDROOM UNITS (TOTAL NUMBER 10 UNITS)	МН	NB	10	0	10	0
LAND REAR OF THE FERNS, WHARF ROAD, GNOSALL, STAFFORD, STAFFORDSHIRE	GNOSALL	GL	18/28668/REM	14/08/2018	RESERVED MATTERS FOR ONE HOUSE TO PERMISSION 16/24969/OUT	МН	NB	1	1	0	1
LAND AT SUNNYSIDE COTTAGE, HIGH STREET, HIXON	HIXON	G	18/29803/FUL	25/06/2019	DETACHED SPLIT LEVEL DWELLING	МН	NB	1	0	1	0

ADDRESS	SETTLEMENT	RECYCLED	PLANNING APPLICATION NO.	DECISION DATE	PROPOSAL	DEVELOPMENT TENURE	DEVELOPMENT TYPE	GROSS NUMBER PROPOSED	GROSS COMPLETIONS TO DATE	GROSS BALANCE REMAINING	NET COMPLETIONS 2019- 2020
LAND ADJ TO NIRVANA STAFFORD ROAD GNOSALL STAFFORD STAFFORD	GNOSALL	GL	17/27461/FUL	23/04/2018	PROPOSED TWO STOREY DETACHED DWELLING ON LAND ADJACENT NIRVANA.	МН	NB	1	1	0	1
CONVERSION SITE AT VICARAGE LANE BARLASTON STOKE ON TRENT STAFFORDSHIRE	BARLASTON	FR	17/25867/LDCP	05/04/2017	CONVERSION SITE AT VICARAGE LANE BARLASTON STOKE ON TRENT STAFFORDSHIRE	МН	CU	1	0	1	0
LAND ADJACENT 104 LONGTON ROAD BARLASTON STOKE ON TRENT STAFFORDSHIRE	BARLASTON	GL	17/26237/OUT	05/10/2017	ERECTION OF DETACHED DWELLING	МН	NB	1	1	0	1
CLAREMONT GARAGE STAFFORD ROAD ECCLESHALL STAFFORD STAFFORDSHIRE ST21 6JP	ECCLESHALL	FE	17/26714/OUT	05/10/2017	OUTLINE APPLICATION FOR RESIDENTIAL DEVELOPMENT (INCLUDING ACCESS, ALL OTHER MATTERS RESERVED)	МН	RN	8	0	8	0

ADDRESS	SETTLEMENT	RECYCLED	PLANNING APPLICATION NO.	DECISION DATE	PROPOSAL	DEVELOPMENT TENURE	DEVELOPMENT TYPE	GROSS NUMBER PROPOSED	GROSS COMPLETIONS TO DATE	GROSS BALANCE REMAINING	NET COMPLETIONS 2019- 2020
M MCDERMOT SALT WORKS FARM SALT WORKS LANE WESTON STAFFORD STAFFORDSHIRE	WESTON	FE	17/26105/OUT	21/11/2017	PROPOSED RESIDENTIAL DEVELOPMENT OF THREE TWO STOREY DWELLINGS AND TWO SEMI- DETACHED DORMER BUNGALOWS	МН	CU	5	0	5	0
65 TYLECOTE CRESCENT, GREAT HAYWOOD, STAFFORD, STAFFORDSHIRE, ST18 0TA	GREAT HAYWOOD	GL	19/31079/REM	29/10/2019	PROPOSED DWELLING	МН	NB	2	0	2	0
LAND AT NEW FARM, STAFFORD ROAD, WOODSEAVES, STAFFORD, STAFFORDSHIRE	WOODSEAVES	G	19/30828/FUL	02/09/2019	DETACHED FOUR BEDROOM DWELLING AND DETACHED GARAGE	МН	NB	1	0	1	0
PLOT TO REAR 75 LONGTON ROAD, BARLASTON, STOKE ON TRENT, ST12 9AU	BARLASTON	GL	18/28514/OUT	11/07/2018	PROPOSED DWELLING WITH FOUR CAR PARKING SPACES AND VEHICULAR ACCESS WILL EXTEND FROM EXISTING ACCESS. PEDESTRIAN ACCESS IS PROPOSED TO THE PUBLIC FOOTPATH WHICH RUNS ALONG THE WEST SITE BOUNDARY	МН	NB	1	0	1	0

ADDRESS	SETTLEMENT	RECYCLED	PLANNING APPLICATION NO.	DECISION DATE	PROPOSAL	DEVELOPMENT TENURE	DEVELOPMENT TYPE	GROSS NUMBER PROPOSED	GROSS COMPLETIONS TO DATE	GROSS BALANCE REMAINING	NET COMPLETIONS 2019- 2020
LAND AT 56 LONGTON ROAD, BARLASTON, STOKE- ON-TRENT, STAFFORDSHIRE	BARLASTON	FR	18/28472/FUL	05/11/2018	REPLACEMENT DWELLING	МН	RN	1	1	0	0
HIGHFIELDS, STAFFORD ROAD, ECCLESHALL, STAFFORD, ST21 6JP	ECCLESHALL	GL	18/29410/FUL	03/12/2018	ERECTION OF A NEW DWELLING HOUSE ON LAND AT HIGHFIELDS.	МН	NB	1	1	0	1
LAND TO THE REAR OF THE LITTLE GEORGE CHERRY TREE CLOSE ECCLESHALL STAFFORD STAFFORDSHIRE	ECCLESHALL	0	18/29004/FUL	18/01/2019	PROPOSED CONSTRUCTION OF DETACHED DWELLING AND GARAGE WITH NEW VEHICULAR ACCESS	МН	CU	1	0	1	0
ROSE COTTAGE, THE HORSESHOE, AUDMORE, STAFFORD, STAFFORDSHIRE, ST20 0HF	GNOSALL	FR	18/29811/FUL	27/02/2019	DEMOLITION OF EXISTING COTTAGE AND OUTBUILDINGS AND ERECTION ON THREE BED BUNGALOW WITH INTEGRAL GARAGE	МН	RN	1	1	0	0
LAND NORTH OF THE BURGAGE	ECCLESHALL	G	17/27766/FUL	06/09/2018	RESIDENTIAL DEVELOPMENT COMPRISING 24 2 BEDROOM, 4 PERSON HOUSES	АН	NB	24	24	0	24
THE GREEN MAN, LEA ROAD, HIXON	HIXON	0	18/28351/FUL	09/09/2019	DEMOLITION OF PUBLIC HOUSE, NEW RETAIL UNIT AND 3 NEW DWELLINGS	МН	CU	3	0	3	-1

ADDRESS	SETTLEMENT	RECYCLED	PLANNING APPLICATION NO.	DECISION DATE	PROPOSAL	DEVELOPMENT TENURE	DEVELOPMENT TYPE	GROSS NUMBER PROPOSED	GROSS COMPLETIONS TO DATE	GROSS BALANCE REMAINING	NET COMPLETIONS 2019- 2020
LAND ADJACENT WHEELWRIGHTS COTTAGE PUDDLE HILL HIXON STAFFORD STAFFORDSHIRE ST18 0NG	HIXON	GL	18/29660/FUL	04/04/2019	DEMOLITION OF TWO-STOREY SIDE EXTENSION AT WHEELWRIGHTS COTTAGE AND THE ERECTION OF A DETACHED BUNGALOW WITH REINSTATEMENT OF EXISTING DRIVE AND PARKING FOR TWO CARS AT COTTAGE	МН	NB	1	0	1	0
LAND ADJACENT GREENWAYS THE GREEN BARLASTON STOKE ON TRENT ST12 9AB	BARLASTON	GL	19/30805/OUT	30/08/2019	NEW DWELLING AND PROPOSED ACCESS	МН	NB	1	0	1	0
CLAREMONT GARAGE STAFFORD ROAD ECCLESHALL STAFFORD STAFFORDSHIRE ST21 6JP	ECCLESHALL	FE	19/30645/REM	11/10/2019	RESERVED MATTERS FOR APPEARANCE, LANDSCAPING, LAYOUT AND SCALE FOR DETAILED DESIGN OF SINGLE DWELLING ACCESSED DIRECTLY OFF STAFFORD ROAD	МН	CU	1	1	0	1

ADDRESS	SETTLEMENT	RECYCLED	PLANNING APPLICATION NO.	DECISION DATE	PROPOSAL	DEVELOPMENT TENURE	DEVELOPMENT TYPE	GROSS NUMBER PROPOSED	GROSS COMPLETIONS TO DATE	GROSS BALANCE REMAINING	NET COMPLETIONS 2019- 2020
LAND ADJACENT TO AUDMORE COTTAGE THE HORSESHOE AUDMORE STAFFORD ST20 0HF	GNOSALL	G	19/30505/FUL	07/11/2019	ERECTION OF A DETACHED 3 BED DWELLING, SINGLE CARPORT AND LOG STORE. REMOVAL OF SECTION OF HEDGE AND WIDENING OF EXISTING FIELD ACCESS. ASSOCIATED HARD STANDING AND LANDSCAPING.	МН	NB	1	0	1	0
ADJ TREE TOPS 59 LONGTON ROAD BARLASTON STOKE ON TRENT STAFFORDSHIRE ST12 9AR	BARLASTON	GL	19/31115/FUL	20/12/2019	ERECTION OF DETACHED DWELLING AND INTEGRAL GARAGE, NEW ACCESS AND DROPPED KERB	МН	NB	1	0	1	0
LAND ADJACENT TO YEW TREE HOUSE EGG LANE HIXON STAFFORD STAFFORDSHIRE	HIXON	G	18/29383/OUT	15/01/2020	DEMOLISH BUILDING; ERECTION OF 11 DWELLINGS (OUTLINE) WITH ACCESS TO BE DETERMINED	МН	CU	11	0	11	0
LAND AT FERNHOLLOW MALTHOUSE LANE BARLASTON STOKE ON TRENT STAFFORDSHIRE	BARLASTON	GL	20/31737/FUL TOTAL	06/03/2020	DEMOLITION OF EXISTING GARAGE TO GIVE WAY FOR PROPOSED DWELLINGHOUSE ON LAND ADJACENT TO FERN HOLLOW.	МН	NB	1 351	0	1	0

RURAL AREA SITES

ADDRESS	SETTLEMENT	RECYCLED	PLANNING APPLICATION NO.	DECISION DATE	PROPOSAL	DVELOPMENT TENURE	DEVELOPMENT TYPE	GROSS NUMBER PROPOSED	GROSS COMPLETIONS TO DATE	GROSS BALANCE REMANING	NET COMPLETIONS 2019 - 2020
FOXLEY FARM, ASPLEY LANE, CHATCULL	CROXTON	G	01/40256/FUL	22/06/2001	CHANGE OF USE FROM FARM BUILDINGS TO DWELLINGS	МН	со	5	2	3	0
CHURCH FARM, CHURCH LANE	BRADLEY	G	04/02381/FUL	02/09/2004	CONVERT BARNS TO DWELLINGS	МН	СО	3	1	2	0
SPOT FARM	SPOT ACRE	G	04/02648/FUL	30/07/2004	BARN CONVERSIONS	MH	CO	3	1	2	0
BANK FARM	CROXTON	G	05/04184/FUL	27/04/2005	CONVERSION & EXENSION TO EXISTING BUILDINGS TO FORM 2 DWELLINGS	МН	со	2	1	1	0
THE HOUGH	PERSHALL	G	05/04185/FUL	02/09/2005	ALTERATIONS TO FARM BUILDINGS TO FORM FOUR DWELLINGS	МН	СО	4	1	3	0
HOME FARM, CRESWELL ROAD	HILDERSTONE	G	05/05590/FUL	17/02/2006	CONVERSION OF AGRICULTURAL BUILDINGS TO FORM TWO DWELLINGS	МН	СО	2	1	1	0
HOOKS GREEN FARM, OLD ROAD	OULTON HEATH	G	06/07477/FUL	20/04/2007	CONVERSION OF BARNS TO FORM DWELLINGS	МН	СО	4	1	3	0
MANOR FARM, HILDERSTONE ROAD	SPOT ACRE	G	09/12281/FUL	06/08/2009	CONVERTION OF AGRICULTURAL BUILDINGS INTO 3 DWELLINGS	MH	СО	3	2	1	0

ADDRESS	SETTLEMENT	RECYCLED	PLANNING APPLICATION NO.	DECISION DATE	PROPOSAL	DVELOPMENT TENURE	DEVELOPMENT TYPE	GROSS NUMBER PROPOSED	GROSS COMPLETIONS TO DATE	GROSS BALANCE REMANING	NET COMPLETIONS 2019 - 2020
BANK FARM HOUSE	SUGNALL	G	10/14099/FUL	01/10/2010	CONVERSION OF A REDUNDANT AGRICUTURAL BUILDING INTO DWELLING	МН	СО	1	0	1	0
JESMONDE SANDON ROAD HILDERSTONE	HILDERSTONE	FR	10/14363/FUL	26/09/2011	BUNGALOW	МН	NC	1	0	1	0
LAND AT WALTONHURST FARM, WALTON HURST LANE	ECCLESHALL	G	10/14723/FUL	21/01/2011	THREE BARN CONVERSIONS	МН	со	3	1	2	0
THE CROWN INN STAFFORD ROAD (A34)	ASTON BY STONE	FE	11/15086/FUL	19/05/2011	CONVERSION OF RESIDENTIAL DWELLING TO 3 ONE BEDROOM APARTMENTS	МН	CE	3	2	1	1
OUTBUILDINGS AT GREEN FARM LOWER ROAD KNIGHTLEY	KNIGHTLEY	FE	11/15667/FUL	23/12/2011	CONVERSION OF BUILDING INTO DWELLING	МН	CE	1	0	1	0

ADDRESS	SETTLEMENT	RECYCLED	PLANNING APPLICATION NO.	DECISION DATE	PROPOSAL	DVELOPMENT TENURE	DEVELOPMENT TYPE	GROSS NUMBER PROPOSED	GROSS COMPLETIONS TO DATE	GROSS BALANCE REMANING	NET COMPLETIONS 2019 - 2020
LAND AT FORMER ACTON MEWS MOSS PIT	STAFFORD	FE	16/23880/FUL	11/05/2016	DEMOLITION OF EXISTING BUILDINGS AND BUILD 3 BED DETACHED BUNGALOW	МН	NC	1	0	1	0
LAND AT ALSTONE FARM, ALSTONE LANE	HAUGHTON	G	12/16586/FUL	17/06/2013	CONVERSION OF BUILDINGS TO FORM 4 DWELLINGS	МН	СО	4	1	3	0
LAND AT HILL FARM	BRADLEY	G	12/16994/FUL	12/07/2012	CONVERSION OF REDUNDANT FARM OUTBUILDING INTO A SINGLE DWELLING	МН	со	1	0	1	0
THE FLUTE, A519	MILL MEECE	FE	15/23379/FUL	08/02/2016	CHANGE OF USE OF FORMER RESTAURANT TO A DWELLING HOUSE	МН	CE	1	1	0	1
HUNTERS MOON	FULFORD	G	15/23155/REM	15/12/2015	DEMOLITION OF EXISTING GARAGE/STORE, PROPOSED NEW DWELLING AND VEHICULAR ACCESS	МН	NC	1	0	1	0
LITTLE FIELDS, FULFORD ROAD	SPOT ACRE	FR	13/18164/FUL	11/12/2013	DEMOLITION OF EXISTING DWELLING AND CONSTRUCTION OF REPLACEMENT DWELLING	МН	NB	1	1	0	0

ADDRESS	SETTLEMENT	RECYCLED	PLANNING APPLICATION NO.	DECISION DATE	PROPOSAL	DVELOPMENT TENURE	DEVELOPMENT TYPE	GROSS NUMBER PROPOSED	GROSS COMPLETIONS TO DATE	GROSS BALANCE REMANING	NET COMPLETIONS 2019 - 2020
WARREN HOUSE FARM, STONE ROAD	MEAFORD	G	13/19375/FUL	18/12/2013	CHANGE OF USE OF AGRICULTURAL BUILDING TO DWELLING HOUSE INC DEMOLITION OF ASSOCIATED OUTBUILDING	МН	CU	1	0	1	0
BUILDINGS AT UPPER ENSON FARM, ENSON LANE	MARSTON	G	14/20648/FUL	03/09/2014	CONVERSION OF AGRICULTURAL BUILDINGS TO FORM THREE DWELLINGS	МН	CU	3	1	2	0
OUTBUILDING AT YEW TREE FARM, WOOTTON LANE, ECCLESHALL, STAFFORD, STAFFORDSHIRE	ECCLESHALL	G	14/21320/POTH	15/01/2015	PRIOR APPROVAL FOR CHANGE OF USE OF AGRICULTURAL BUILDING TO A DWELLINGHOUSE (USE CLASS C3) AND FOR ASSOCIATED OPERATIONAL DEVELOPMENT	МН	CU	1	0	1	0
REAR OF 5 GOLBORN AVENUE STOKE ON TRENT ST3 7LT	MEIR HEATH	GL	16/23948/FUL	16/09/2016	ERECTION OF 3 DETACHED DWELLINGS TO THE REAR OF 5 GOLBORN AVENUE	МН	NB	3	0	3	0

ADDRESS	SETTLEMENT	RECYCLED	PLANNING APPLICATION NO.	DECISION DATE	PROPOSAL	DVELOPMENT TENURE	DEVELOPMENT TYPE	GROSS NUMBER PROPOSED	GROSS COMPLETIONS TO DATE	GROSS BALANCE REMANING	NET COMPLETIONS 2019 - 2020
OFFLEY MILL, OFFLEY BROOK, ECCLESHALL, STAFFORD	BISHOPS OFFLEY	G	14/21551/FUL	10/06/2015	ERECTION OF MILL WORKERS DWELLING HOUSE AND GARAGE NEEDED TO MAINTAIN THE OPERATION OF OFFLEY BROOK WATER MILL.	МН	NB	1	1	0	1
OUTBUILDING AT 38 GRINDLEY LANE, MEIR HEATH, STOKE ON TRENT, STAFFORDSHIRE	MEIR HEATH	GL	15/22030/FUL	21/07/2015	CONVERSION OF EXISTING OUTBUILDING TO A DWELLING	МН	CU	1	1	0	1
PARK FARM, UTTOXETER ROAD, MILWICH, STAFFORD, STAFFORDSHIRE. ST18 0EH	MILWICH	G	16/25003/FUL	03/05/2017	PRIOR APPROVAL OF PROPOSED CHANGE OF USE OF AN AGRICULTURAL BARN TO FORM 4 RESIDENTIAL UNITS	МН	CU	4	0	4	0
DEVELOPMENT AT SPRING COTTAGE, NEWCASTLE ROAD, KNOWL WALL, STOKE ON TRENT	BEECH	FR	13/18213/FUL	25/09/2015	REPLACEMENT DWELLING	МН	RN	1	1	0	0
SPRING COTTAGE FARM, MOUNT ROAD, MEAFORD, STONE, STAFFORDSHIRE	MEAFORD	FR	15/22812/FUL	26/10/2015	REPLACEMENT DWELLING AND OUTBUILDINGS	МН	RN	1	0	1	0

ADDRESS	SETTLEMENT	RECYCLED	PLANNING APPLICATION NO.	DECISION DATE	PROPOSAL	DVELOPMENT TENURE	DEVELOPMENT TYPE	GROSS NUMBER PROPOSED	GROSS COMPLETIONS TO DATE	GROSS BALANCE REMANING	NET COMPLETIONS 2019 - 2020
LAND AT WOOD EATON MANOR, BROAD LANE, CHURCH EATON, STAFFORD. ST20 0BB	CHURCH EATON	FR	15/22997/FUL	23/11/2015	REPLACEMENT DWELLING AND CREATION OF NEW VEHICULAR ACCESS TOGETHER WITH ASSOCIATED WORKS	МН	RN	1	0	1	0
LAND AT SAW MILL, FERNHILL ROAD	SUTTON	FE	17/26644/FUL	23/08/2017	THE ERECTION OF A 3 BED HOUSE 2 STOREY WITH ATTACHED GARAGE	МН	NB	1	0	1	0
LAND AT WINDMILL LANE CROXTON STAFFORD STAFFORDSHIRE	CROXTON	G	15/23268/FUL	26/04/2016	CREATION OF AN EARTH SHELTERED DWELLING	МН	NB	1	1	0	1
LAND BETWEEN BARKERS LANE AND MOOR LANE GAYTON STAFFORD STAFFORDSHIRE	STAFFORD	FE	16/23990/PAR	24/05/2016	PRIOR APPROVAL OF PROPOSED CHANGE OF USE OF AGRICULTURAL BUIDLING TO DEWLLING HOUSE (USE CLASS C3) AND ASSOCIATED OPERATIONAL DEVELOPMENT	МН	CU	1	1	0	1

ADDRESS	SETTLEMENT	RECYCLED	PLANNING APPLICATION NO.	DECISION DATE	PROPOSAL	DVELOPMENT TENURE	DEVELOPMENT TYPE	GROSS NUMBER PROPOSED	GROSS COMPLETIONS TO DATE	GROSS BALANCE REMANING	NET COMPLETIONS 2019 - 2020
MORETON FARM, BISHTON LANE, WOLSELEY BRIDGE, STAFFORD, STAFFORDSHIRE. ST18 0XD	COLEY	FR	15/21698/FUL	03/08/2016	REPLACEMENT FARMHOUSE	МН	RN	1	0	1	0
LAND AT CHETWYND HALL FARM SHAY LANE FORTON NEWPORT STAFFORDSHIRE	LOWER SUTTON	G	16/24457/REM	30/08/2016	RESERVED MATTERS APPLICATION FURTHER TO 15/23215/OUT (APPEARANCE, LANDSCAPING, LAYOUT AND SCALE)	МН	NB	1	1	0	1
UPPER MORETON FARMHOUSE BISHTON LANE WOLSELEY BRIDGE STAFFORD STAFFORDSHIRE ST18 0XD	WOLSELEY BRIDGE	G	16/24367/PAR	09/08/2016	CONVERSION OF EXISTING AGRICULTURAL BUILDING INTO THREE DWELLINGS	МН	CU	3	1	2	1

ADDRESS	SETTLEMENT	RECYCLED	PLANNING APPLICATION NO.	DECISION DATE	PROPOSAL	DVELOPMENT TENURE	DEVELOPMENT TYPE	GROSS NUMBER PROPOSED	GROSS COMPLETIONS TO DATE	GROSS BALANCE REMANING	NET COMPLETIONS 2019 - 2020
LAND OFF SUTTON LANE AND GUILD LANE, AQUALATE, NEWPORT	SUTTON	G	15/22374/FUL	12/10/2016	NEW FIVE BEDROOM HOUSE WITH ASSOCIATED LIVING, DINING, KITCHEN AND GAMES ROOM, TOGETHER WITH ENERGY RESEARCH FACILITIES AND INTEGRAL GARAGE, AS WELL ASSOCIATED LANDSCAPING	МН	NB	1	0	1	0
SAXONS HOLLOW, BURY BANK, MEAFORD, STONE, STAFFORDSHIRE, ST15 0QA	MEAFORD	FR	17/26072/FUL	13/06/2017	REPLACEMENT DWELLING	МН	RN	1	0	1	0
LAND OFF WOODSIDE ROAD GNOSALL	GNOSALL	G	18/28053/REM	17/04/2019	CONSTRUCTION OF A PERMANENT AGRICULTURAL WORKERS DWELLING	МН	NB	1	0	1	0

ADDRESS	SETTLEMENT	RECYCLED	PLANNING APPLICATION NO.	DECISION DATE	PROPOSAL	DVELOPMENT TENURE	DEVELOPMENT TYPE	GROSS NUMBER PROPOSED	GROSS COMPLETIONS TO DATE	GROSS BALANCE REMANING	NET COMPLETIONS 2019 - 2020
AGRICULTURAL BUILDING ADJACENT TO TOLL HOUSE FARM LICHFIELD ROAD SANDON STAFFORD STAFFORDSHIRE	SALT	0	18/28438/FUL	21/08/2018	TO CONVERT AN UNUSED BARN INTO A WILD LIFE CENTRE AND FIRST FLOOR ACCOMMODATION (SUI GENERIS) WITH A GARAGE EXTENSION	МН	CU	1	1	0	1
LAND SOUTH OF SHIRLEYWICH LONDON ROAD PASTUREFIELDS STAFFORD STAFFORDSHIRE	HIXON	G	15/22518/FUL	20/03/2017	CONSTRUCTION OF 196 BERTH NARROWBOAT MARINA, FACILITIES BUILDING, DRY DOCK/WORKSHOP, PUMP OUT BUILDING; CAR PARKING; ACCESS AND LANDSCAPING (MANAGERS FLAT - 3 BED)	МН	NB	1	0	1	0
SHREDICOTE FARM, SHREDICOTE LANE	BRADLEY	G	10/14503/EXT	14/02/2011	BARN CONVERSION TO FORM FOUR DWELLINGS	МН	СО	4	0	4	0

ADDRESS	SETTLEMENT	RECYCLED	PLANNING APPLICATION NO.	DECISION DATE	PROPOSAL	DVELOPMENT TENURE	DEVELOPMENT TYPE	GROSS NUMBER PROPOSED	GROSS COMPLETIONS TO DATE	GROSS BALANCE REMANING	NET COMPLETIONS 2019 - 2020
BARN ADJACENT TO GRANARY COTTAGE CHARTLEY MANOR MEWS UTTOXETER ROAD CHARTLEY STAFFORD STAFFORD	CHARTLEY	0	17/25651/FUL	30/06/2017	BARN CONVERSION CONSISTING OF TWO NEW DWELLINGS AND TO SUPPORT THE RESTORATION AND CONSERVATION OF THE GRADE II LISTED BARNS AT CHARTLEY MANOR MEWS AND THE PROPOSAL TO INCORPORATE TWO NEW AFFORDABLE DWELLINGS FOR THE PURPOSE OF RENTING (SEE ALSO 17/25652/	МН	CU	2	0	2	0
HAND AND CLEAVER INN BUTT LANE RANTON STAFFORD	RANTON	0	17/26272/FUL	30/08/2017	CONVERSION OF PART OF A FORMER PUBLIC HOUSE INTO TWO DWELLINGS WITH GARDENS PARKING AND GARAGES.	МН	CU	2	0	2	0
FLEDGLING FARM OLD HALL ROAD MILL MEECE STAFFORD ST21 6QT	MILL MEECE	0	17/26393/FUL	09/08/2017	CONVERSION OF UNDERUTILISED AGRICULTURAL BUILDING TO A RESIDENTIAL DWELLING	МН	CU	1	0	1	0

ADDRESS	SETTLEMENT	RECYCLED	PLANNING APPLICATION NO.	DECISION DATE	PROPOSAL	DVELOPMENT TENURE	DEVELOPMENT TYPE	GROSS NUMBER PROPOSED	GROSS COMPLETIONS TO DATE	GROSS BALANCE REMANING	NET COMPLETIONS 2019 - 2020
FORMER SANDON SCHOOL CHURCH LANE SANDON STAFFORD STAFFORDSHIRE ST18 0DB	SANDON	0	17/26693/FUL	26/09/2017	CHANGE OF USE - FORMER SCHOOL, ALTERATION AND EXTENSION TO TWO DWELLINGS	МН	CU	2	0	2	0
THE HALSTEADS UTTOXETER ROAD MILWICH STAFFORD ST18 0HB	FRADSWELL	FR	17/26358/FUL	03/10/2017	PART-DEMOLITION OF EXISTING DWELLING, CONSTRUCTION OF REPLACEMENT DWELLING, CONSTRUCTION OF DETACHED CARPORT AND REORIENTATION OF RESIDENTIAL CURTILAGE	МН	RN	1	0	1	-1
BARN ADJACENT FLATTS FARM BALAAMS LANE MOSS GATE STONE STAFFORDSHIRE	FULFORD	O	17/26757/FUL	25/10/2017	CONVERSION OF EXISTING RURAL BUILDING TO FORM DWELLING	МН	CU	1	1	0	1
BRANCOTE FARM TIXALL ROAD TIXALL STAFFORD STAFFORDSHIRE ST18 0XX	TIXALL	0	17/26837/PAR	25/10/2017	PRIOR APPROVAL TO CHANGE OF USE AGRICULTURAL BUILDING TO TWO DWELLINGS	МН	CU	2	0	2	0

ADDRESS	SETTLEMENT	RECYCLED	PLANNING APPLICATION NO.	DECISION DATE	PROPOSAL	DVELOPMENT TENURE	DEVELOPMENT TYPE	GROSS NUMBER PROPOSED	GROSS COMPLETIONS TO DATE	GROSS BALANCE REMANING	NET COMPLETIONS 2019 - 2020
WALTON HEATH FARM COMMON LANE STONE STAFFORDSHIRE ST15 0BX	STONE	G	17/26687/FUL	10/11/2017	CHANGE OF USE OF BARNS TO 2 DWELLINGS WITH ACCESS, PARKING AND GARDENS	МН	со	2	0	2	0
FARM BUILDINGS, RADMORE LANE FARM, RADMORE LANE, GNOSALL, STAFFORD, STAFFORDSHIRE	GNOSALL	GF	17/27659/FUL	08/02/2018	CHANGE OF USE FROM AGRICULTURAL BUILDINGS TO DWELLING HOUSES	МН	CU	2	0	2	0
BARN NORTH EAST OF HOME FARM COTWALTON ROAD COTWALTON STONE STAFFORDSHIRE	COTWALTON	GF	19/30423/PAR	05/06/2019	CHANGE OF USE OF AGRICULTURAL BUILDING INTO A SINGLE RESIDENTIAL DWELLING	МН	COU	1	0	1	0

ADDRESS	SETTLEMENT	RECYCLED	PLANNING APPLICATION NO.	DECISION DATE	PROPOSAL	DVELOPMENT TENURE	DEVELOPMENT TYPE	GROSS NUMBER PROPOSED	GROSS COMPLETIONS TO DATE	GROSS BALANCE REMANING	NET COMPLETIONS 2019 - 2020
OUTBUILDING AT BRIDGE LANE, STOWE BY CHARTLEY	AMERTON	G	18/27820/PAR	06/04/2018	NOTIFICATION FOR PRIOR APPROVAL FOR A PROPOSED CHANGE OF USE OF AGRICULTURAL BUILDING TO A DWELLING HOUSE (CLASS C3) AND ASSOCIATED OPERATIONAL DEVELOPMENT	МН	CU	1	0	1	0
LYNTON, CHURCH LANE, BRADLEY, STAFFORD, ST18 9DY	BRADLEY	FR	18/27827/FUL	29/05/2018	DEMOLITION OF EXISTING SINGLE STOREY DWELLING AND ERECTION OF NEW SINGLE STOREY DWELLING	МН	RN	1	1	0	0
LONG LANE HEAD FARM, LONG LANE, STOKE ON TRENT, ST15 8SN	FULFORD	G	18/28141/FUL	01/05/2018	CONVERSION OF DERELICT BARN TO SINGLE RESIDENTIAL DWELLING	МН	CU	1	0	1	0
BLACKLAKE FARM, 85 HILDERSTONE ROAD, MEIR HEATH, STOKE ON TRENT, STAFFORDSHIRE, ST3 7NS	MEIR HEATH	FR	18/28033/FUL	01/06/2018	DEMOLITION OF EXISTING DWELLING AND OUTBUILDINGS AND ERECTION OF REPLACEMENT DWELLING	МН	RN	1	1	0	0

ADDRESS	SETTLEMENT	RECYCLED	PLANNING APPLICATION NO.	DECISION DATE	PROPOSAL	DVELOPMENT TENURE	DEVELOPMENT TYPE	GROSS NUMBER PROPOSED	GROSS COMPLETIONS TO DATE	GROSS BALANCE REMANING	NET COMPLETIONS 2019 - 2020
BARN, SUNNYSIDE, BUTTERHILL BANK, BURSTON, STAFFORD, STAFFORDSHIRE, ST18 0DT	BURSTON	G	17/27668/FUL	19/07/2018	CONVERSION OF AN AGRICULTURAL BARN TO FORM A DWELLING	МН	CU	1	0	1	0
LAND ADJACENT TO 378 SANDON ROAD, MEIR HEATH, STOKE- ON-TRENT, STAFFORDSHIRE	MEIR HEATH	GL	18/28721/OUT	17/10/2018	OUTLINE APPLICATION FOR DETACHED DWELLING AND GARAGE WITH NEW ACCESS AND WIDENING EXISTING ACCESS TO 3.5M (ALL MATTERS RESERVED); DEMOLISH GARAGE.	МН	NB	1	0	1	0
THE OLD SMITHY, HARTLEY GREEN ROAD, GAYTON, STAFFORD, ST18 0HJ	GAYTON	FE	18/28930/FUL	25/10/2018	CHANGE OF USE OF REDUNDANT FORGE TO CREATE A SIBNGLE THREE- BEDROOM DWELLINGHOUSE	МН	CU	1	0	1	0
LITTLE ANKERTON FARM, ANKERTON LANE, STURBRIDGE, ST21 6LZ	STURBRIDGE	FR	18/29052/FUL	13/11/2018	THE PROPOSED DEVELOPMENT INCLUDES THE DEMOLITION OF THE EXISTING COTTAGE AND CONSTRUCTION OF A NEW DWELLING.	МН	RN	1	1	0	0

ADDRESS	SETTLEMENT	RECYCLED	PLANNING APPLICATION NO.	DECISION DATE	PROPOSAL	DVELOPMENT TENURE	DEVELOPMENT TYPE	GROSS NUMBER PROPOSED	GROSS COMPLETIONS TO DATE	GROSS BALANCE REMANING	NET COMPLETIONS 2019 - 2020
LAND AT RAILWAY COTTAGES, BADNALL WHARF, COLDMEECE, STAFFORD, STAFFORDSHIRE	COLDMEECE	0	18/28413/FUL	04/12/2018	CONVERSION OF EXISTING TELEPHONE EXCHANGE TO FORM DWELLING HOUSE	МН	CU	1	0	1	0
DOXEYWOOD FARM, THORNEYFIELDS LANE, HYDE LEA, STAFFORD, ST18 9BY	HYDE LEA	FR	18/28983/FUL	07/12/2018	DEMOLITION OF EXISTING DWELLING AND ERECTION OF REPLACEMENT DWELLING, LANDSCAPING AND ASSOCIATED WORKS	МН	RN	1	1	0	0
LAND AT FORMER DERRINGTON GARAGE, LONG LANE, DERRINGTON, STAFFORD, ST18 9LL	DERRINGTON	0	18/29001/REM	12/12/2018	ALL REMAINING RESERVED MATTERS FOR APPEARANCE, LANDSCAPING, LAYOUT AND SCALE TO PROVIDE TWO DWELLINGS	МН	CU	2	2	0	2
HARLEYTHORN HOUSE, HARLEY THORN LANE, BEECH, STOKE ON TRENT, ST4 8SL	BEECH	FR	19/30620/FUL	06/08/2019	DEMOLITION OF EXISTING DWELLING AND TWO OUTBUILDINGS AND CONSTRUCTION OF REPLACEMENT DWELLING, LANDSCAPING AND ASSOCIATED WORKS	МН	RN	1	0	1	0

ADDRESS	SETTLEMENT	RECYCLED	PLANNING APPLICATION NO.	DECISION DATE	PROPOSAL	DVELOPMENT TENURE	DEVELOPMENT TYPE	GROSS NUMBER PROPOSED	GROSS COMPLETIONS TO DATE	GROSS BALANCE REMANING	NET COMPLETIONS 2019 - 2020
IVY COTTAGE CARAVAN PARK WITHIN LANE HOPTON STAFFORD STAFFORDSHIRE ST18 0AP	HOPTON	0	18/29280/FUL	03/12/2018	THREE PARK HOMES ON LAND AT THOMPSON PARK HOMES, IVY COTTAGE, WITHIN LANE, HOPTON, STAFFORD	МН	CU	3	3	0	3
THE FERNS, GINGER LANE, CROXTON, STAFFORD, STAFFORDSHIRE, ST21 6NF	CROXTON	G	18/28792/LDCP	28/01/2019	TO ESTABLISH THAT THE PROPOSED BUILDING WORKS TO CONVERT AN AGRICULTURAL BUILDING INTO RESIDENTIAL ARE PERMITTED.	МН	CU	1	0	1	0
GROUNDS MANS HOUSE, STALLINGTON, SPORTS CLUB, FULFORD LANE, BLYTHE BRIDGE, STOKE ON TRENT, STAFFORDSHIRE, ST11 9BF	STALLINGTON	0	18/29693/FUL	23/01/2019	CHANGE OF USE AND CONVERSION OF FORMER SPORTS PAVILION AND CHANGING ROOMS TO FORM A SINGLE DWELLINGHOUSE (USE CLASS C3) WITH PROPOSED EXTENSIONS AND ALTERATIONS	МН	CU	1	0	1	0

ADDRESS	SETTLEMENT	RECYCLED	PLANNING APPLICATION NO.	DECISION DATE	PROPOSAL	DVELOPMENT TENURE	DEVELOPMENT TYPE	GROSS NUMBER PROPOSED	GROSS COMPLETIONS TO DATE	GROSS BALANCE REMANING	NET COMPLETIONS 2019 - 2020
OUTLINE APPLICATION FOR TWO NEW DETACHED DWELLINGS INCLUDING DETAILS OF ACCESS AND LAYOUT. ALL OTHER MATTERS RESERVED	BLYTHE BRIDGE	G	18/28825/OUT	22/02/2019	OUTLINE APPLICATION FOR TWO NEW DETACHED DWELLINGS INCLUDING DETAILS OF ACCESS AND LAYOUT. ALL OTHER MATTERS RESERVED	МН	NB	2	0	2	0
DRUMBLE HOUSE, SCHOOL LANE, CHEBSEY, STAFFORD, STAFFORDSHIRE, ST21 6JU	CHEBSEY	0	18/29507/FUL	01/02/2019	CONVERSION OF EXISTING GARAGE AND OUTBUILDING TO RESIDENTIAL DWELLING.	МН	CU	1	1	0	1
23 ADAMTHWAITE DRIVE, BLYTHE BRIDGE, STOKE ON TRENT, ST11 9HL	FULFORD	FR	18/29822/LDCP	18/02/2019	TO CHANGE USE FROM C3 TO C4	МН	CU	1	0	1	0
FLASHBROOK MANOR FARM, BEARS LANE, FLASHBROOK, NEWPORT	FLASHBROOK	G	18/28846/FUL	12/03/2019	TWO X 4 BED DETACHED HOUSES WITH GARAGES; NEW ACCESSES	МН	NB	2	0	2	0
LAND AT PENFOLD FARM, TRENTHAM ROAD, STOKE ON TRENT, STAFFORDSHIRE	STOKE ON TRENT	G	18/29447/FUL	12/03/2019	LAND AT PENFOLD FARM, TRENTHAM ROAD, STOKE ON TRENT, STAFFORDSHIRE	МН	CU	1	0	1	0

ADDRESS	SETTLEMENT	RECYCLED	PLANNING APPLICATION NO.	DECISION DATE	PROPOSAL	DVELOPMENT TENURE	DEVELOPMENT TYPE	GROSS NUMBER PROPOSED	GROSS COMPLETIONS TO DATE	GROSS BALANCE REMANING	NET COMPLETIONS 2019 - 2020
BLORE PIPE COTTAGE, LANGOT LANE, FAIR OAK, STAFFORD, ST21 6PR	FAIR OAK	0	18/29783/FUL	29/03/2019	CONVERSION OF AN EXISTING DOUBLE GARAGE AND ATTACHED SWIMMING POOL INTO A TWO BEDROOM DWELLING	МН	CU	1	1	0	1
WHITE HART FARM, ECCLESHALL ROAD, GREAT BRIDGEFORD, STAFFORD, ST18 9QB	GREAT BRIDGEFORD	FR	18/29821/FUL	04/03/2019	DEMOLITION OF STRUCTURALLY UNSAFE (FIRE DAMAGED) HOUSE AT WHITE FARM WITH A REPLACEMENT HOUSE	МН	RN	1	0	1	-1
44 WOODSIDE DRIVE, MEIR HEATH, ST3 7JW	MEIR HEATH	FR	19/29869/FUL	06/03/2019	DEMOLISH DWELLING AND CONSTRUCTION OF REPLACEMENT DWELLING, NEW GARAGE AND NEW VEHICLE ACCESS	МН	RN	1	1	0	0
HIGHFIELDS FARM, THE GREEN, BARLASTON, STOKE ON TRENT, STAFFORDSHIRE, ST12 9AF	BARLASTON	FR	19/29898/FUL	06/03/2019	REPLACEMENT DWELLING	МН	RN	1	0	1	0

ADDRESS	SETTLEMENT	RECYCLED	PLANNING APPLICATION NO.	DECISION DATE	PROPOSAL	DVELOPMENT TENURE	DEVELOPMENT TYPE	GROSS NUMBER PROPOSED	GROSS COMPLETIONS TO DATE	GROSS BALANCE REMANING	NET COMPLETIONS 2019 - 2020
LAND AT 32 ADAMTHWAITE DRIVE, BLYTHE BRIDGE, STOKE ON TRENT, STAFFORDSHIRE	BLYTHE BRIDGE	GL	19/29913/FUL	27/03/2019	ERECTION OF DETACHED TWO STOREY DWELLING	МН	NB	1	1	0	1
LAND ADJACENT TO LICHFIELD ROAD, STONE	STONE	G	18/27783/OUT	07/10/2019	OUTLINE PLANNING APPLICATION FOR AFFORDABLE HOUSING AND A LOCAL SHOPPING AND SERVICE CENTRE	АН	NB	20	0	20	0
7 SUTHERLAND CRESCENT BLYTHE BRIDGE STOKE ON TRENT ST11 9JT	BLYTHE BRIDGE	FR	18/29497/LDCP	05/12/2018	LAWFULN DEVELOPMENT CERTIFICATE - PROPOSED CHANGE OF USE OF DWELLING TO CHILDRENS CARE HOME (3 RESIDENTS)	МН	CU	-1	0	-1	0
24 THE PARKWAY TRENTHAM STOKE ON TRENT ST4 8AG	TRENTHAM	FR	18/29789/FUL	25/04/2019	DEMOLITION OF EXISTING DWELLING AND CONSTRUCTION OF REPLACEMENT DWELLING	МН	RN	1	0	1	0
LAND OFF BLACKWATERS ROAD OFFLEY HAY STAFFORD STAFFORDSHIRE	OFFLEY HAY	G	19/30097/FUL	16/04/2019	ERECTION OF AGRICULTURAL WORKERS DWELLING	МН	NB	1	1	0	1

ADDRESS	SETTLEMENT	RECYCLED	PLANNING APPLICATION NO.	DECISION DATE	PROPOSAL	DVELOPMENT TENURE	DEVELOPMENT TYPE	GROSS NUMBER PROPOSED	GROSS COMPLETIONS TO DATE	GROSS BALANCE REMANING	NET COMPLETIONS 2019 - 2020
HERON BROOK FISHERIES SLINDON ROAD SLINDON STAFFORD STAFFORDSHIRE ST21 6QP	SLINDON	FE	18/29719/FUL	14/05/2019	ERECTION OF PERMANENT DWELLING AS MANAGER ACCOMMODATION AND POLYTUNNEL FISH HATCHERY	МН	NB	1	0	1	0
361 SANDON ROAD MEIR HEATH STOKE ON TRENT STAFFORDSHIRE ST3 7LJ	MEIR HEATH	FR	19/30080/FUL	07/05/2019	REPLACEMENT OF EXISTING DWELLING TO PROVIDE NEW THREE BEDROOM DWELLING AND DETACHED GARAGE	МН	RN	1	0	1	0
WOLSELEY COACH HOUSE MAIN ROAD WOLSELEY BRIDGE STAFFORD STAFFORDSHIRE ST17 0XP	BISHTON	FE	19/30354/POTH	24/05/2019	NOTIFICATION PRIOR APPROVAL - CHANGE OF USE FROM STORAGE BUILDING TO TWO DWELLINGS	МН	CU	2	0	2	0
MEADOW CROFT MEADOW DRIVE BLURTON STOKE ON TRENT ST3 3DT	BLURTON	0	19/30371/FUL	27/06/2019	CHANGE OF USE OF THE NURSERY BUILDINGS TO TWO SEPARATE DWELLINGS	МН	CU	2	0	2	0
THE BOROUGHS LONG COMPTON LANE RANTON STAFFORD ST18 9JT	RANTON	G	19/30424/FUL	12/06/2019	CHANGE OF USE OF AGRICULTURAL BUILDING INTO A SINGLE RESIDENTIAL DWELLING	МН	CU	1	0	1	0

ADDRESS	SETTLEMENT	RECYCLED	PLANNING APPLICATION NO.	DECISION DATE	PROPOSAL	DVELOPMENT TENURE	DEVELOPMENT TYPE	GROSS NUMBER PROPOSED	GROSS COMPLETIONS TO DATE	GROSS BALANCE REMANING	NET COMPLETIONS 2019 - 2020
LAND TO REAR OF THE GABLES	GREAT BRIDGEFORD	G	15/22164/REM	12/06/2015	RESERVED MATTERS FOR CONSTRUCTION OF A DORMER COTTAGE PLUS A DOUBLE GARAGE	МН	NB	1	0	1	0
WALTON GRANGE WALTON GRANGE LANE MORETON NEWPORT STAFFORDSHIRE TF10 9DW	MORETON	G	18/29536/FUL	01/07/2019	CONVERSION OF AGRICULTURAL BUILDINGS TO CREATE THREE DWELLINGS, INCLUDING ASSOCIATED DRAINAGE AND PARKING, IN CONJUNCTION WITH 18/29537/LBC	МН	CU	3	2	1	2
LAND ADJACENT TO 378 SANDON ROAD MEIR HEATH STOKE ON TRENT STAFFORDSHIRE	MEIR HEATH	GL	18/29787/FUL	16/07/2019	DETACHED HOUSE AND GARAGE; NEW ACCESS AND WIDENED ACCESS; RETENTION OF BRICK WALLS AND PILLARS.	МН	NB	1	0	1	0
LAND AT SWAN PIT NURSERY NEWPORT ROAD SWAN PIT STAFFORD STAFFORDSHIRE	SWAN PIT	G	19/31226/REM	02/07/2019	SINGLE DWELLING AND ACCESS	МН	NB	1	0	1	0

ADDRESS	SETTLEMENT	RECYCLED	PLANNING APPLICATION NO.	DECISION DATE	PROPOSAL	DVELOPMENT TENURE	DEVELOPMENT TYPE	GROSS NUMBER PROPOSED	GROSS COMPLETIONS TO DATE	GROSS BALANCE REMANING	NET COMPLETIONS 2019 - 2020
HIGH OFFLEY STUD FARM PEGGS LANE HIGH OFFLEY STAFFORD ST20 0NG	HIGH OFFLEY	G	19/30653/FUL	23/07/2019	ERECTION OF LOG CABIN FOR A RURAL ENTERPRISE WORKER	АН	NB	1	0	1	0
BARN AT NEW HOUSE FARM NEWPORT ROAD HAUGHTON STAFFORD STAFFORDSHIRE	HAUGHTON	G	19/30306/FUL	20/08/2019	CONVERSION OF AN EXISTING BARN INTO A DWELLING	МН	CU	1	0	1	0
GRINDLEY LODGE AYNSLEYS DRIVE BLYTHE BRIDGE STOKE ON TRENT ST11 9HJ	BLYTHE BRIDGE	FR	19/30662/FUL	07/08/2019	DEMOLITION OF EXISTING, DILAPIDATED EARLY 20TH CENTURY RENDERED DETACHED DWELLING AND CONSTRUCTION OF TWO NEW DETACHED DWELLINGS WITH ASSOCIATED GARAGES	МН	RN	2	0	2	0

ADDRESS	SETTLEMENT	RECYCLED	PLANNING APPLICATION NO.	DECISION DATE	PROPOSAL	DVELOPMENT TENURE	DEVELOPMENT TYPE	GROSS NUMBER PROPOSED	GROSS COMPLETIONS TO DATE	GROSS BALANCE REMANING	NET COMPLETIONS 2019 - 2020
THE DOWN HOUSE FARM BRADLEY LANE LEVEDALE STAFFORD STAFFORDSHIRE ST18 9AH	LEVEDALE	G	19/30943/PAR	18/09/2019	PRIOR APPROVAL - CHANGE OF USE OF AGRICULTURAL BUILDING TO DWELLINGHOUSE	МН	CU	1	0	1	0
OLD ROAD GARAGE OLD ROAD BARLASTON STOKE ON TRENT ST12 9EQ	BARLASTON	FE	19/30459/FUL	11/10/2019	CHANGE OF USE FROM COMMERCIAL GARAGE INTO SIX NEW DWELLINGS (CLASS C3) AND IMPROVEMENT OF VEHICULAR ACCESS.	МН	CU	6	0	6	0
LAND AT CASTLE FARM GARSHALL GREEN STAFFORD STAFFORDSHIRE ST18 0EP	GARSHALL GREEN	G	19/30850/FUL	01/10/2019	PROPOSED FARMHOUSE AND DETACHED DOUBLE GARAGE	МН	NB	1	0	1	0
THE HOLLIES FARM HIGH OFFLEY ROAD WOODSEAVES STAFFORD ST20 0LH	WOODSEAVES	G	18/27781/FUL	06/11/2019	CONVERSION OF AGRICULTURAL BUILDINGS TO FIVE DWELLINGS	МН	CU	5	0	5	0

ADDRESS	SETTLEMENT	RECYCLED	PLANNING APPLICATION NO.	DECISION DATE	PROPOSAL	DVELOPMENT TENURE	DEVELOPMENT TYPE	GROSS NUMBER PROPOSED	GROSS COMPLETIONS TO DATE	GROSS BALANCE REMANING	NET COMPLETIONS 2019 - 2020
SOUTH BROW MAIN ROAD ADBASTON STAFFORD ST20 0QB	ADBASTON	FR	19/30803/FUL	06/11/2019	REPLACEMENT DWELLING	МН	RN	1	0	1	-1
THE COACH HOUSE SANDON HALL LICHFIELD ROAD SANDON STAFFORD STAFFORDSHIRE ST18 0BY	SANDON	G	19/30931/LDCP	14/11/2019	LAWFUL DEVELOPMENT CERTIFICATE - PROPOSED CONVERSION OF COACH HOUSE TO SINGLE DWELLING AND REBUILDING OF EXISTING GARAGE BLOCK IN ACCORDANCE WITH PERMISSION 93/29155/FUL	МН	DC	1	0	1	0
STANDON HALL MAER LANE STANDON STAFFORD STAFFORDSHIRE ST21 6RA	STANDON	0	19/30860/COU	20/12/2019	CHANGE OF USE TO AN EVENT VENUE (CLASS D2 USE) AND A SEPARATE DWELLING HOUSE (CLASS C3 USE); CAR PARKING AND ASSOCIATED WORKS; RETENTION OF 2.4M HIGH TRELLIS SCREENS TO FORMER WARD OUTBUILDINGS	МН	CU	1	0	1	0

ADDRESS	SETTLEMENT	RECYCLED	PLANNING APPLICATION NO.	DECISION DATE	PROPOSAL	DVELOPMENT TENURE	DEVELOPMENT TYPE	GROSS NUMBER PROPOSED	GROSS COMPLETIONS TO DATE	GROSS BALANCE REMANING	NET COMPLETIONS 2019 - 2020
LAND ADJACENT BROOKSIDE COTTAGES WOOD EATON ROAD CHURCH EATON STAFFORD STAFFORD	WOOD EATON	G	19/30998/FUL	18/12/2019	DEMOLITION OF COVERED CATTLE YARD AND CONVERSION OF VACANT FORMER AGRICULTURAL BUILDINGS INCLUDING TWO STOREY EXTENSION TO FORM A SINGLE DWELLING WITH ASSOCIATED CURTILAGE.	МН	CU	1	0	1	0
NUTMERE COTTAGE OLDERSHAWS LANE SHEBDON STAFFORD STAFFORDSHIRE ST20 0PX	SHEBDON	FR	19/30063/FUL	24/01/2020	PROPOSED DEMOLITION OF EXISTING DWELLING, REPLACEMENT THREE BEDROOM DWELLING WITH REVISED PEDESTRIAN AND VEHICULAR ACCESS, DETACHED DOUBLE GARAGE AND BIN STORE	МН	RN	1	0	1	-1

ADDRESS	SETTLEMENT	RECYCLED	PLANNING APPLICATION NO.	DECISION DATE	PROPOSAL	DVELOPMENT TENURE	DEVELOPMENT TYPE	GROSS NUMBER PROPOSED	GROSS COMPLETIONS TO DATE	GROSS BALANCE REMANING	NET COMPLETIONS 2019 - 2020
2 WALTON HURST COTTAGES WELL LANE WALTON STAFFORD STAFFORDSHIRE ST21 6JS	WALTON	FR	19/31287/FUL	25/02/2020	CONVERSION OF TWO COTTAGES TO FORM ONE DWELLING WITH PROPOSED EXTENSION AND PARTIAL DEMOLITION OF EXISTING DWELLINGS AND STORE OUTBUILDINGS.	МН	DC	1	0	1	0
DOXEYWOOD FARM THORNEYFIELDS LANE HYDE LEA STAFFORD STAFFORDSHIRE ST18 9BY	HYDE LEA	G	19/31427/PAR	28/02/2020	PRIOR APPROVAL - CHANGE OF USE OF AGRICULTURAL BUILDING TO DWELLINGHOUSES	МН	CU	3	0	3	0
LAND AT IVYHOUSE DRIVE BARLASTON STOKE ON TRENT STAFFORDSHIRE	BARLASTON PARK	FR	18/28215/FUL	13/03/2020	DEMOLITION OF EXISTING GARAGE BLOCKS, LOCAL CONVENIENCE SHOP AND BUNGALOW AND THE CREATION OF 13 NEW BUNGALOWS AND LOCAL CONVENIENCE SHOP	АН	RN	13	0	13	0

ADDRESS	SETTLEMENT	RECYCLED	PLANNING APPLICATION NO.	DECISION DATE	PROPOSAL	DVELOPMENT TENURE	DEVELOPMENT TYPE	GROSS NUMBER PROPOSED	GROSS COMPLETIONS TO DATE	GROSS BALANCE REMANING	NET COMPLETIONS 2019 - 2020
LOWER FARM DROINTON LANE GRINDLEY STAFFORD ST18 0LX	DROINTON	G	19/31051/FUL	18/03/2020	CHANGE OF USE AND CONVERSION OF A RANGE OF AGRICULTURAL BUILDINGS TO FORM 4NO RESIDENTIAL UNITS	МН	CU	4	0	4	0
MANOR HOUSE FARM MODDERSHALL OAKS MODDERSHALL STONE STAFFORDSHIRE ST15 8TG	MODDERSHALL	G	19/31240/COU	03/03/2020	CHANGE OF USE OF AN AGRICULTURAL BUILDING TO A DWELLING	МН	CU	1	0	1	0
HOLLYBANK FARM SUMMERHILL MILWICH STAFFORD STAFFORDSHIRE ST18 0EJ	MILWICH	G	19/31497/COU	16/03/2020	CHANGE OF USE OF AGRICULTURAL BUILDING TO FORM A CLASS C3 DWELLING HOUSE	МН	CU	1	0	1	0
GORSE VIEW HARTWELL LANE HARTWELL STONE STAFFORDSHIRE ST15 8TL	HARTWELL	G	20/31804/FUL	24/03/2020	RETROSPECTIVE APPLICATION FOR CONVERSION OF FORMER FARM BUILDING INTO A SINGLE DWELLING.	МН	CU	1	1	0	1

ADDRESS	SETTLEMENT	RECYCLED	PLANNING APPLICATION NO.	DECISION DATE	PROPOSAL	DVELOPMENT TENURE	DEVELOPMENT TYPE	GROSS NUMBER PROPOSED	GROSS COMPLETIONS TO DATE	GROSS BALANCE REMANING	NET COMPLETIONS 2019 - 2020
96 GRINDLEY LANE MEIR HEATH STOKE ON TRENT	MEIR HEATH	FE	18/28748/OUT	19/11/2019	DEMOLISH BUILDINGS; RESIDENTIAL DEVELOPMENT (OUTLINE) WITH DETAILS OF ACCESS FOR APPROVAL	МН	CU	7	0	7	0
			TOTAL	·			·	211	43	168	18

• A planning permission (17/25759/OUT) relating to a site at Blackies Lane, adjacent to the Stone settlement boundary, is currently the subject of appeal. At the time of writing the Planning Inspector had not yet determined this appeal. This permission would see the delivery of 20 dwellings. As such this permission have not been included in the above planning commitment data. Once this situation has been resolved future editions of this report will update the data as necessary.

Appendix B - Sites Awaiting the signing of a Section 106 Agreement

ADDRESS	SETTLEMENT	RECYCLED	PLANNING APPLICATION NO.	DECISION DATE	PROPOSAL	DEVELOPMENT TENURE	DEVELOPMENT TYPE	GROSS NUMBER PROPOSED	GROSS COMPLETIONS TO DATE	GROSS BALANCE REMAINING	NET COMPLETIONS 2019 - 2020
LAND BETWEEN BOAT YARD AND CHANDLER'S WAY, NEWCASTLE ROAD, STONE	STONE	G	15/23264/FUL		CONSTRUCTION OF 4 HOUSES. 14.04.2018 CHECK WITH MA - RESOLUTION BUT NO S106.	МН	NB	4	0	4	0
LAND NORTH OF BEACONSIDE, STAFFORD	STAFFORD	G	16/25450/OUT		OUTLINE PLANNING APPLICATION FOR MIXED-USE DEVELOPMENT INCLUIDING THE DEVELOPMENT OF UP TO 2,000 DWELLINGS	MH/AH	NB	1,825	0	1,825	0
			TOTAL					1,829	0	1,829	0

Appendix C – C2 Residential Accommodation

ADDRESS	SETTLEMENT	RECYCLED	PLANNING APPLICATION NO.	DECISION DATE	PROPOSAL	TENURE	ТУРЕ	NUMBER PROPOSED	COMPLETIONS TO DATE	GROSS BALANCE REMAINING	NET COMPLETIONS 2019- 2020
ADI	SETT	REC	PLANNING	DECISI	PRO	<u> </u>	F	GROSS NUME	GROSS CON	GROSS	NET COMPI
LAND SCC DEVELOPMENT SERVICE PARCEL 4, RIVERWAY, STAFFORD	STAFFORD	FE	15/23103/FUL	08/02/2016	ERECTION OF THREE STOREY BLOCK OF SUPPORTED LIVING UNITS WITH ASSOCIATED OPEN SPACE AND CAR PARKING	МН	NB	15	15	0	15
LAND AT THE MANOR HOUSE NURSING HOME, BURTON MANOR ROAD, STAFFORD. ST18 9AT	HYDE LEA	G	18/28160/FUL	30/03/2017	OUTLINE CONSENT FOR THE ERECTION OF 3 NO. BUILDINGS TO PROVIDE SUPPORTED CARE ACCOMMODATION (ACCESS TO) BE CONSIDERED), RESERVED MATTERS RELATING TO APPLICATION 15/22084/OUT	МН	NB	40	40	0	40

PLAYING FIELD ADJ CASTLEFIELDS SURGERY, NEWPORT ROAD, STAFFORD, STAFFORDSHIRE	STAFFORD	G	17/26180/FUL	26/02/2018	ERECTION OF ASSISTING LIVING AND EXTRA CARE RETIREMENT LIVING ACCOMMODATION	МН	NB	63	63	0	63
LAND NORTH OF MARSTON GRANGE - CARE FACILITY	STAFFORD	G	16/24595/OUT	10/10/2018	1 (60 BED) ELDERLY LIVING FACILITY (C2)	МН	NB	60	0	60	0
SISTER DORA REST HOME, BROCTON ROAD, MILFORD, STAFFORD, ST17 0UH	STAFFORD	FR	17/26941/FUL	20/06/2018	DEMOLITION OF EXISTING CARE HOME; CONSTRUCT NEW CARE HOME (USE CLASS C2); NEW ACCESS AND CAR PARK	МН	RN	71	71	0	24
HEYFIELDS RESIDENTIAL HOME, TITTENSOR ROAD, TITTENSOR, STOKE ON TRENT, STAFFORDSHIRE, ST12 9HG	STAFFORD	FR	17/27453/FUL	19/04/2018	PROPOSED EXTENSION TO EXISTING PALLIATIVE CARE UNIT TO PROVIDE 12 ADDITIONAL BEDROOMS, IN PLACE OF EXISTING VACANT BARN AND STABLES	МН	NB	12	12	0	12
ST JOSEPHS CONVENT NURSING HOME, LICHFIELD ROAD, STAFFORD, ST17 4LG	STAFFORD	FR	17/27577/COU	07/09/2018	CHANGE OF USE TO RESIDENTIAL CARE HOME (C2) WITH INTERNAL WORKS (ALSO SEE 17/27578/LBC)	МН	CU	13	0	13	0

7 SUTHERLAND CRESCENT BLYTHE BRIDGE STOKE ON TRENT ST11 9JT	BLYTHE BRIDGE	FR	18/29497/LDCP	05/12/2018	LAWFUL DEVELOPMENT CERTIFICATE - PROPOSED CHANGE OF USE OF DWELLING TO CHILDRENS CARE HOME (3 RESIDENTS)	МН	CU	3	0	3	0
94 STONE ROAD, STAFFORD	STAFFORD	FR	17/26110/FUL	26/02/2019	SHELTERED APARTMENT SCHEME FOR RETIREMENT LIVING	MH/AH	DC	26	0	26	0
STANDON HALL RESIDENTIAL HOME MAER LANE STANDON STAFFORD STAFFORDSHIRE ST21 6RA	STANDON	FE	19/30860/COU	15/08/2016	CHANGE OF USE FROM C2 RESIDENTIAL INSTITUTION TO C3 FOR USE AS A DWELLING	МН	CU	-24	0	-24	0
1 PARK LANE COTTAGE PARK LANE HIGH OFFLEY STAFFORD ST20 0NB	HIGH OFFLEY	FR	19/30513/LDCP	24/07/2019	LAWFUL DEVELOPMENT CERTIFICATE - PROPOSED CHANGE OF USE FROM CLASS C3 DWELLINGHOUSE TO A CLASS C2 RESIDENTIAL CARE HOME FOR UP TO THREE YOUNG PEOPLE	МН	CU	1	0	1	0

LAND ADJACENT TO THE FILLYBROOKS (A34) WALTON STONE ST15 0AH	STONE	G	19/29876/FUL	07/10/2019	ERECTION OF A SIXTY SIX BEDROOM, TWO- STOREY CARE HOME FOR OLDER PEOPLE, WITH ASSOCIATED ACCESS, CAR PARKING AND LANDSCAPING	МН	NB	66	0	66	0
MULBERRY HOUSE STAFFORD ROAD WOODSEAVES STAFFORD STAFFORDSHIRE ST20 0NR	WOODSEAVES	FR	19/31448/COU	15/01/2020	CHANGE OF USE FROM C3 (DWELLING HOUSE) TO C2 (RESIDENTIAL INSTITUTIONS)	МН	CU	1	1	0	0
STONE HOUSE FARM CHURCH LANE SANDON STAFFORD STAFFORDSHIRE ST18 0DB	SANDON	FR	19/31325/COU	07/02/2020	CHANGE OF USE FROM C3 (DWELLINGHOUSE) TO C2 (CARE HOME)	МН	CU	4	0	4	0
TOTAL							351	202	149	154	
DISCOUNTED TOTAL						245	147	98	120		

All Site Totals

Settlement/ Source	Gross Number Proposed	Gross Completions to Date*	Gross Balance Remaining	Net Completions 2019 - 20
Stafford Town Total	1,146	233	913	161
Stone Town Total	226	191	35	28
Key Service Villages Total	351	174	177	59
Rural Areas Total	211	43	168	18
Pending Sites (S106) Total	4	0	4	0
Allocated Sites Pending S106	1,825	0	1,825	0
C2 Permissions Total**	245	147	98	120
SDL Sites Totals (sites with planning permission only)***	4,222	1,415	2,807	366
OVERALL TOTALS	8,230	2,203	6,027	752

^{*}This column shows the number of completions to date on sites currently identified within this Housing Monitor. Please see Table 1 in the main body of the report to see the total number of cumulative completions since the start of the plan period.

^{**}Bedroomed C2 completions to date and completions in 2019/2020 have been discounted; therefore the totals differ slightly from those in Appendix C.

^{***}Excluding sites subject to Section 106 being signed.

Note: The above table does not include sites which are allocated through the Local Plan but have not been granted planning permission. In addition, totals can not be used to compare against the percentages in Policy SP4 of the Plan for Stafford Borough.

Appendix D - Definitions

Previously Developed Land (PDL or Brownfield) - as defined in the National Planning Policy Framework (NPPF)

Land which is or was occupied by a permanent structure, including the curtilage of the developed land (although it should not be assumed that the whole of the curtilage should be developed) and any associated fixed surface infrastructure. This excludes: land that is or was last occupied by agricultural or forestry buildings; land that has been developed for minerals extraction or waste disposal by landfill, where provision for restoration has been made through development management procedures; land in built-up areas such as residential gardens, parks, recreation grounds and allotments; and land that was previously developed but where the remains of the permanent structure or fixed surface structure have blended into the landscape.

Greenfield

Greenfield land for the purpose of this monitor is land which has not been occupied by a permanent structure, including land in both rural and urban areas. The conversion of agricultural buildings falls within the Greenfield definition as does the development of garden land of existing dwellings.