



Issue 2 - Sustainability Appraisal (SA) and Habitats Regulation Assessment (HRA)

2.1 Is PSB2 supported by the SA and HRA?

2.2 Do any adverse effects identified in the SA require significant mitigation, and how does PSB2 address these issues?

We note the PFSB2 does not specifically sustainability in relation to the proximity of sites and adjacent facilities. We consider this is particularly relevant when considering edge of town site for inclusion within settlement boundaries. Appendix 1 is an assessment that was prepared for a recent appeal for a site at the intersection of Tixall Road and Baswich Lane.

The outcome of this review is a sustainability assessment for the edge of town locations that rank locations in relation access to usual facilities.

The Plan for Stafford Borough - Part 2 - Examination - Hearing Statement - Issue 2



APPENDIX 1



Consultations

It is noted that the LPA Case Officer report lists consultation responses received and the Case Officer has considered these within the report and concluded that there is no residual consultation response that should prevent development other than the LPA's and Parish Councils view that the site is outside the Sustainable Settlement.

From the above review of the LPA Case Officer Report the Appellant concludes that the LPA review of the application did not fully follow the relevant Policies, whereas, in fact the application complies with the SBC Policies and, therefore, it is requested that this Appeal should be allowed..

3. Compliance with Policy SP7: SPATIAL PRINCIPLE 7 – SUPPORTING THE LOCATION OF NEW DEVELOPMENT

As noted the Appellant considers that the LPA has not considered compliance with Policy SP7 criteria in favour of simply assessing the site against the draft Settlement Boundary while acknowledging the draft does not carry full weight, this is evident by the lack of comment against the criteria of SP7.

In the Appellant's assessment of the criteria of Policy SP7 included in the submitted Design and Access Statement and the submitted Review of PSB Part 2 Draft this concludes that the site should be considered to be part of the Sustainable Settlement of Stafford.

Since the Decision Notice SBC agreed to provide their consideration of compliance with SP7 and this is discussed in the Common Ground section. From this SBC consider that the application did not satisfy Policy SP7 criteria a), c) and d) and it is these criteria that are further discussed to demonstrate the application's compliance. These criteria are repeated below.

"Settlement Boundaries will be established in accordance with the following criteria. Prior to the establishment of the actual boundaries these principles will be used to assess the acceptability of individual proposals at the Settlements. Settlement Boundaries will be defined to ensure that development within that boundary will, in principle, be acceptable because it:

- a) is in, or adjacent to, an existing settlement;
- c) is accessible and well related to existing facilities;"
- d) is accessible by public transport, or demonstrates that the provision of such services could be viably provided;





Criteria a) is in, or adjacent to, an existing settlement;

The SBC PSB Part 2 Draft document provides some clarification in Section 2.17 and 2.25 for the assessment of sites on the edge of settlements which are useful to confirm the development site should be included with in the Sustainable Settlement.

This aspect is further considered in the Common Ground section and it is concluded that the site should be considered to be part of the Sustainable Settlement.

Criteria c) is accessible and well related to existing facilities;"

This criterion is further discussed in the Common Ground section and the Sustainability section where it is clearly demonstrated that development at this location is better connected and served by the facilities of Stafford than many other sites around Stafford.

The LPA's stated concern is that the site's nearest services are at Littleworth.

It is assumed that the LPA's reference to Littleworth is primarily in relation to proximity to local shops. Unfortunately, the LPA do not appear to have read the Design and Access Statement fully which shows the closest convenience store as being the Cooperative Food store on Baswich Lane which is 0.9 miles from the development site. The Littleworth Shops are 1.4 miles from the development site. However, since the application being submitted we are aware of new shops being opened on the Beacon Business and Retail Park which is 0.6 miles from the development site. This development now has outline planning permission.

The Sustainability Assessment section considers a range of typical facilities and services for 14 properties in addition to this site to provide a comparative assessment.

This property was ranked 5th of the 15 sites considered (1st being the best). This demonstrates that this site is in a more sustainable location than 66% of the edge of town site considered.

Criteria d) is accessible by public transport, or demonstrates that the provision of such services could be viably provided;

As above this criterion is further discussed in the Common Ground section and the Sustainability Assessment section where it is clearly demonstrated that development at this location is better connected and served by the facilities of Stafford than many other sites around Stafford.

The LPA's stated concern is that the site is served by a rural bus service.

The nearest bus stop is shown on the appended bus time tables as "Stafford, adj. crematorium". This bus stop is with 100m of the property. Staffordshire County Council (SCC) show the site is served by routes 826, 828 and 841. It is noted that SCC class the 828 and 841 bus services are "more frequent".





The 828 service has two buses per hour and the 841 service has one bus per hour i.e. there are three buses per hour.

Therefore, it is apparent that the development is readily accessible by public transport.

Local bus time tables are included in Appendix B with partial extracts included below.

Mondays to Fridays Service 828 828 Service Restrictions Notes Stafford Town Centre, Gaol Square (Stand 1) § Stafford Town Centre, Chell Road (Stand B1) 59 Stafford Town Centre, Guildhall Shopping Centre (Stand 1) 29 31 31 32 34 § Stafford Town Centre, adj Mill Bank Stafford Town Centre, opp Railway Station § Stafford Town Centre, adj Pilgrim Street 1534 Stafford Town Centre, adj The Sun Littleworth, adj Lammascote Road Littleworth, opp Metropolitan Littleworth, opp Cull Avenue § Littleworth, opp Coton Avenue Stafford, at Stafford General Hospital Stafford, adj Katherine House Kingston Hill, opp Morris Man § Kingston Hill, adj Sheringham Covert. Beaconside, opp University § Beaconside, adj Staffordshire University Stafford, adj Beacon Business Park Littleworth, adj St Thomas Street Kingston Hill, opp Perkins 35 Kingston Hill, adj Avon Rise § Kingston Hill, opp 256 Tixall Road Kingston Hill, adj Wolseley Road § Stafford, adj Crematonum § rixali, opp Little Brancote Trxall, opp Church § Great Haywood, adj Abbeyfields Great Haywood, nr Clifford Arms 50 22 50 52 53 54 54 56 § Great Haywood, acj Rockhouse Drive then Little Haywood, opp Lamb & Flag at § Little Haywood, adj St Marys Abbey these Colwich, opp St Michael and All Angels Church mins Colwich, adj Dobree Close past Bishton, opp Shell Garage each § Bishton, adj Bishton Lane Wolseley Bridge, adj Garden Centre 58 28 hour





841 / 841A

Stafford - Great Haywood - Hixon - Uttoxe

Direction of stops: where shown (eg: W-bound) this is the compass direction towards which

Monday	s to	Frid	avs
monda	95 65	1 114	

Service	841	841	841	841	841	841	841	841A	841	841
Service Restrictions	-1	2						1	2	
Notes	Sch	NSch						Sch	NSch	
Stafford, adj Kingsway	-	-	-	340	-	-	-	1535	1	-
Stafford, opp Rowley Avenue	-	-	-	-	-	-	-	1536	-	-
Stafford Town Centre, adi Pilgrim Street		-	-	-	-	-	-	1539	-	-
Stafford Town Centre, adj The Sun	-	-	-	-	-	-	-	1540	-	-
stafford Town Centre, adj Shrewsbury Arms	0715	0715	0900	1000	1100	1300	1400	1545	1545	1740
Littleworth, adj Lammascote Road	0718	0718	0903	1003	1103	1303	1403	1547	1548	1743
Littleworth, opp Metropolitan	9718	0718	0903	1003	1103	1303	1403	1548	1548	1743
Littleworth, opp Cull Avenue	0719	0719	0904	1004	1104	1304	1404	1549	1549	1744
Kingston Hill, opp Perkins	0720	0720	0905	1005	1105	1305	1405	1550	1550	1745
Kingston Hill, adj Avon Rise	0721	0721	0906	1008	1106	1306	1408	1551	1551	1746
Kingston Hill, opp 256 Tixall Road	0722	0722	0907	1007	1107	1307	1407	1552	1552	1747
lingston Hill, adj Wolseley Road	0723	0723	0908	1008	1108	1308	1408	1553	1553	1748
§ Stafford, adj Crematorium	0724	0724	0909	1009	1109	1309	1409	1554	1554	1749

From the above specific review of points of Policy identified by SBC as being non compliment the Appellant concludes that the LPA review of these points is not consistent with SBC stated criteria (SP7 criteria a) or the LPA review has been misinformed of the relevant facts (SP7 criteria c & d). Therefore, it is requested that this Appeal should be allowed.

4. Sustainability Assessment

The Appellant's Design and Access statement section 4.1 provides a comprehensive list of services and facilities in close proximity to the application site. The Appellant has noted that key services are within a short walking distance. This demonstrates the sustainable location of the application site. It is noted that the list contains a significant error i.e. the distance from the appeal site to Stafford Town Centre is only 2 miles and not 4 miles as written.

The Decision Notice reason for refusal states that the development would represent an unsustainable form of development. It is considered that primarily this comment is made on the basis that the LPA consider the site to be outside the Settlement Boundary. The issue of sustainability is also reflected in the LPA's consideration of the criteria listed in Policy SP7 (refer to the Compliance with Policy SP7 section and the Common Ground section and Appendix C4).

The LPA Officer report confirms that the site benefits from the associated local services and facilities of Stafford, however, the post Decision Notice response received 16/10/15 states that there are concerns about the proximity of the site to services, in particular shops and regular bus routes. Specific responses





to these points are provided in Compliance with Policy SP7 section. It is noted that these issues are not included in the Policy SP7 criteria and should not form part of the consideration.

Notwithstanding the specific SP7 criteria clearly the issue of 'Sustainable Development or Settlement' is topical and this is often related to proximity to services and facilities. To assess this with some science the development site is compared to 14 other sites spread around Stafford, all within the proposed settlement boundary by either 200m or 1km. Appendix B1 sows the sites considered.

It is appreciated that many different studies could be made to consider a host of criteria but it is hoped that this study can be accepted to be representative.

The study records the travel distance to each facility/service and simply totals these distances with the lower scores being more sustainable sites. Each site is ranked against each criterion.

The following Sustainability Assessment presents the data both in a table and graphically.

Appendix B shows the location of sites considered and the facilities/ services closest to each site. Please note that the maps do not attempt to show, for example, all pubs, they to show relevant facilities around each site being considered. The following categories are considered:

- **A Schools, further education:** Primary School, High School, College or University. The nearest non fee paying (other than university) education site is considered. Faith schools have not been included other than Church of England.
- B Health care: Doctors Surgery/Pharmacy, Hospital. Private Health care site are not included.
- **C Shops:** Local Shops, Supermarket and Town Centre. Local convenience stores are considered. Small corner shops are not included.
- **D Transport links:** Bus Stop, Train Station. Distance to 'more Frequent' bus services are included. Refer to SCC bus route maps in Appendix B for 'more frequent' and 'less frequent' lists.
- **E Faith:** Church. Church of England site only are considered as being more mainstream.
- **F Restaurants and Public Houses**: The nearest restaurant or public house that serves food is considered. Fast food or takeaway stores are not considered.
- **G Fitness:** Sports ground, Gym, Open space for walking. Open space for walking has been assessed as being a 20 minute walk and this has been taken as being at least 800m or an area greater than 0.4ha.
- **H Employment sites:** Industrial estates, Trading estates, Retail park, Town centre. Small site are not considered.



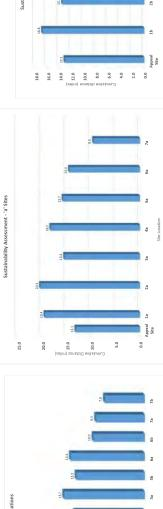
Sustanabilty Assessment and Summary with Site Ranking

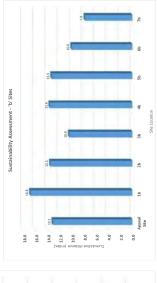
Planning Application 15/22261/FUL Appeal Distances are considered as the greater of the majority of people/families. For this reason mainstream options are considered ag faith achools are not considered other than Church of England.
Location are proposed activement boundary
Location are pages at the within the proposed activement boundary

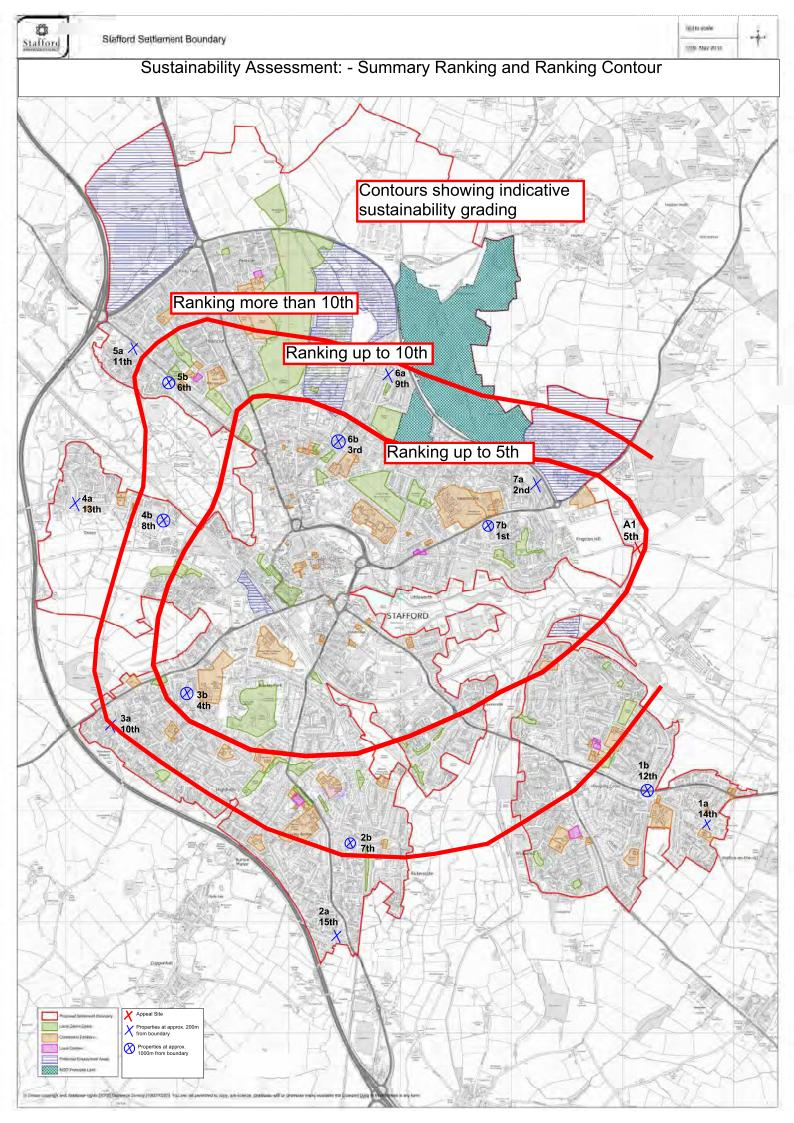
Continue	Map Reference Notes Sheet Criteria i A Schools,		Criteria Schools, further education:	Appeal site - A1 Strance ST180VD Distance	1a ST170LU Distance	1b Distance				_	4a ST161HL Distance	4b S7161ED	ED Distance	5a Distance ST161PU	Sa Shiance STIGIPU Distance STIGIPE	Sa 59 66 66 Goldence STIGIPU Distance STIGIPE Distance STIGILU Distance	Ss Sb 65 65 66 66 66 66 66 66 66 66 66 66 66	Sa 59 66 66 Goldence STIGIPU Distance STIGIPE Distance STIGILU Distance
1	H Pri	Z #	Primary School High School	۶	ary	hary		Community Primary Stafford Manor High	Castlechurch Primary KingEdward VI High					Tillington Manor Primary Sir Graham Balfour High 1.8	Tillington Manor 0.8 Primary Sir Graham 1.8 Balfour High	Tilligeto Nation (Academy Perinary Perinary Cardemy Sir Garbam Sir Garbam Sir Garbam 1.8 Baffour High 1.9	The control of the co	nor Link Minkelbon Data Minkelbon
Particular Par			TOTAL RANKING					Station college	agailor promose				e e	4.6		4.6 4.2 4.2 12 12	2.0 Station comega 1.0 Station comega 4.6 1.2 1.2 1.2 1.2 1.2 1.2 1.2 1.2 1.2 1.2	2.0 Station Conege 1.0 Station Conege 1.1 Station C
1	N Nii		Health care: Doctor's surgery Hosptial			g Cross Health Hospital		Rising Brook Surgery County Hospital	Castlefields Surgery County Hospital	Castlefields Surgery County Hospital			Holmcroft Surgery County Hospital		0.6 Holmcroft Surgery 2.9 County Hospital	0.6 Holmoroft Surgery 0.3 Cross St Surgery 2.9 County Hospital 2.6 County Hospital	0.6 Holmoroft Surgery 0.3 Cross St Surgery 2.9 County Hospital 2.6 County Hospital	0.6 Holmeroff Surgery 0.3 Cross Surgery 1.0 Control Surgery 1.0 County Hospital 1.4
Figure 3 of Cooperative 2 of Cooperative			TOTAL												3.5	3.5 2.9 11 6	3.5 2.9 2.9 11 6 6	3.5 2.9 2.9 1.9 11 6 6 8 3
1.5 1.5	v		Shops:	iness and				Torre Descent	0403				or de se	ď	O Connectation 0.3	on co	Connectation 0.3 Toron Europe	Proceeding 0.3 Trace Europe 1.1 Trace Europe 0.7 Proceedings
1			SANKING					esaldy over	No. of				2000000000	3 ∞	anno sada co	3 conductions 3	3 (250 Laples) A.A. (250 Laples) 3.4 (250 Laples)	3 coolings At coolings 0.0
14. 1 1 1 1 1 1 1 1 1 1 1 1 1 1 1 1 1 1		П	Supermarket			ALDI		Co-opertative	Tesco	Tesco			[jq]	1.4	1.4 Lidl 1.2	Lidl 12 Lidl	Lidi 12 Lidi	Lidl 1.2 Lidl 1.3 Lidl 0.7 ASDA
1. 2. 2. 2. 2. 2. 2. 2.			ANKING	15	10	9	13	1	13	3	13	4	10		7	7 8	7 8 2	7 8 2
14 15 15 15 15 15 15 15	D1&D2 Tr				10			6, 6A, 54, 75, 76 Stafford Train Station	9 Stafford Train Station			Train			x14 0.1 Stafford Train 1.6 Station 1.6	0.1 11 Stafford Train 1.6 Station	0.1 1.1 0.1 1.1 Stafford Train Stafford Train 1.6 Station 1.6 Stat	0.1 11 0.1 1.0 0.3 74,75,825 Sufford Train Sufford Train Stafford Train 1.6 Station 1.1 St
String Control Contr					33	3.0	2.5			1.0	1.7	1.2	2.0		1.7	1.7 1.7 1.7 8 8		1.7 8
Fig. 10 Fig. 12 Fig.	3		Faith: Church					St Peter's Church	St Mary's Church		5 & St	& St	Bertelin Church	- 0.	st Bertelin Church 0.2		0.2 Sandon Church	0.2 Sandon Church 0.2 St Patricks Church
Control of the cont	~	a.	ANKING	13	1	9	15	7	12	12	9	8	12		9	9		9 9
Companies and			Reatuarant or Public House House with Food			Wildwood		The Royal Oak	Kings Horse	Kings Horse				The T	The Holmcroft 0.3	0.3 Market Square	0.3 Market Square	0.3 Market Square 1.3 Market Square
Substitution Subs		T	AMKING		77	17	,	٥			13	13	٥	ļ	7	7	8 24 24	S 2
1	ope efter		ess: in space for walking	30(a)	lene			Stafford 21 Footpath	Western Downs				2	North Enc Communi Grounds	North End Community Grounds 0.2	Charley Rd Playing 0.2 Field 0.2	Charley Rd Playing 0.2 Frekd	Charley Rd Playing Charley Rd Playing 0.2 Field
Automaticate Communication	Ī	-	ANKING	7	15	12	7	15	4	12	12	13	6		4	4	4 4 7	4 4
Microsoft Bistage 0.6 Glaveroule Recal Park 1.4 Park 1.2 Region 1.3 Region 0.3 Downy 1.0 Downy 0.5 Downy 1.0 Downy 0.5 Downy 1.0 Downy 0.5 Downy 1.0 D	<u> </u>	<u> </u>	nployment sites: dustrial estates or Retail park					Queensvile Retail	Town Centre					Town (Tollgate Industrial	Common Road/ St Tollgate Industrial Albans Industrial	Common Road/St Tollgate Industrial Albans Industrial Stafford
12 14 15 15 15 15 15 15 15 15 15 15 15 15 15	<u> </u>	5 5 5	Town centre dustrial estates or Retail parl Town centre	s s	Queensvile Retail Park 1.7 Alstom Power 2.1	18		Park Town Centre (edge of)	(edge of) Town Centre		Sentre	entre	y Fields Friars Roatial	9 E	(edge of) 1.3 Trinity Fields 1.0		1.3 Estate Town Centre 1.0 (edge of)	1.3 Estate 0.6 Site 0.3 Technology Park Town Centre 100 Town Centre 10 (edge of) 1.0 (edge of) 0.5 Hoseltal
111 104 163 703 115 154 104 117 118 119 118 118 118 118 118 118 118 118			TOTAL	1.2	3.8	3.2					2.5	1.4	222		2.3		1.6	1.6
5 14 22 15 7 10 4 13 8			Sustainability Comparision:		19.4	16.8	20.3			10.4	18.2	13.6	15.7		13.3	13.3		14.4
			RANKING - All sites RANKING - 'a' sites	15 R	14	a ·	15			च ।	13	00	11.0		9 1	6 E	on m	m '

The aventur on the project decision is considered (active faith the chain chain of the project o

25.0 20.0









As can be seen this property was ranked 5th of the 15 sites considered (1st being the best). This demonstrates that this site is in a more sustainable location than 66% of the edge of town site considered.

The Sustainability Contour map is clearly indicative but it is helpful to illustrate relativity between the Appeal site and others site around Stafford.

From the above Sustainability Assessment the Appellant concludes that the development site is in fact better placed in relation to the town's services and facilities than many other edge of town sites that are within the proposed Settlement Boundary. Therefore, it is requested that this Appeal should be allowed.

5. Common Ground

The Appellant has attempted to establish common ground with the LPA and copies of emails with the LPA included in Appendix C.

In particular, the email from SBC's M Ellis of 16/9/15 provides a further interpretation of the LPA's view of the Appeal site and the draft Settlement Boundary. An extract of this email follows:

"It has not yet been possible to review all of the representations which have been made to the consultation on the draft Plan for Stafford Borough part 2, however, given the defensible boundary in the form of Baswich Lane and the change in character from what will likely be a fairly dense urban form in the Eastern SDL to the looser pattern of housing on the opposite side of the Baswich Lane the Council does not consider at this point in time that it is likely to recommend that the settlement boundary is moved. You will, of course, appreciate that this comment is made without having had the benefit of reviewing all of the representations and your submission will be fully considered in relation to the draft plan."

We are of the opinion that the LPA's reasons given above for not considering 1 Brancote Row and other adjacent properties to be part of the Settlement of Stafford are not in accordance with the clear criteria presented in both Policy SP7 and the PSB Part 2 Draft. For example, concepts such as 'change of character' and 'density' are not mentioned as part of the criteria for SP7 or in the Methodology listed in the Part 2 Consultation document. Even so, it is difficult to believe that the five houses directly fronting on to Baswich Lane are not of a similar density being a terrace of three and a pair of semi-detached houses.

The LPA's view of a 'defensible boundary' appears to hark back to a Residential Development Boundary approach to contain development rather than the requirement to firstly define the existing settlement plus identify additional land for future housing. For this site it should simply be a matter of the facts as

